

Image Source: ESRI 2016 Date: 7-24-16

1,500 3,000



Location Map Seaside Landing Flagler County, Florida



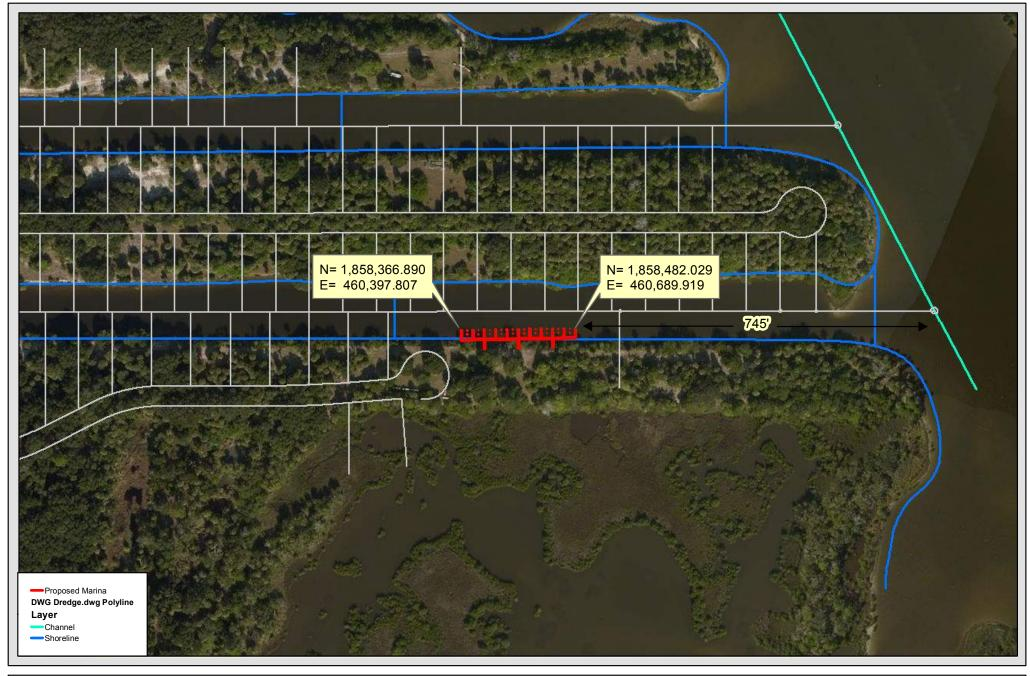


0 400 800 Feet



Location Map Seaside Landing Flagler County, Florida





0 50 100 Feet

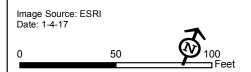


Aerial Map Seaside Landing Marina Flagler County, Florida



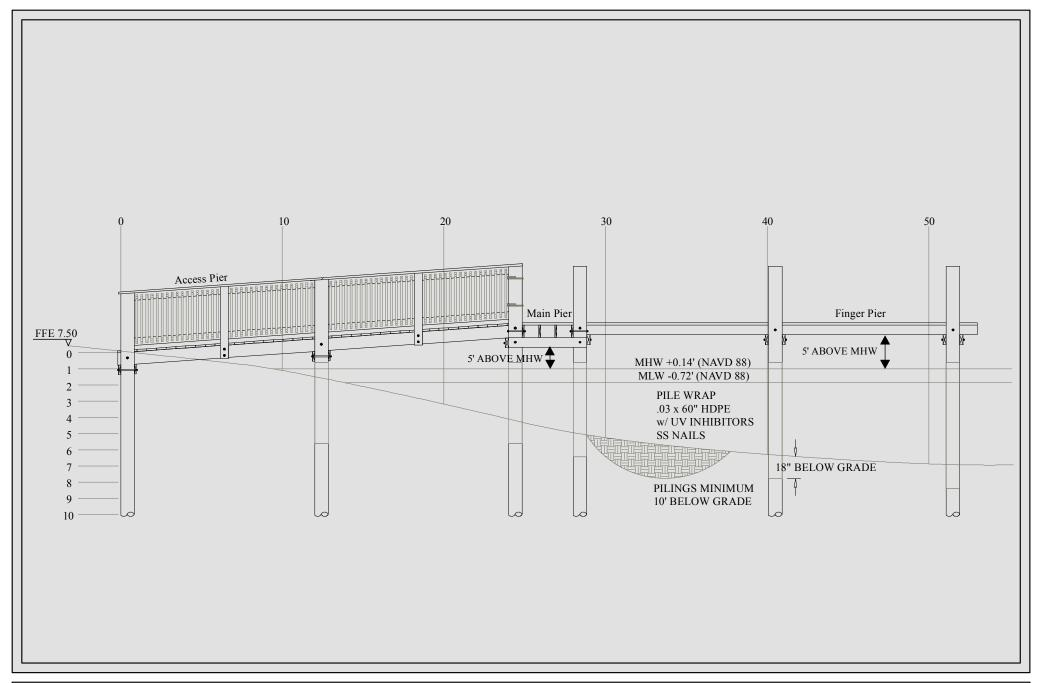
WWW.ATLANTICECO.COM 904-347-9133 | jody@atlanticeco.com 217 Gallicia Ave | St. Augustine, FL 32086





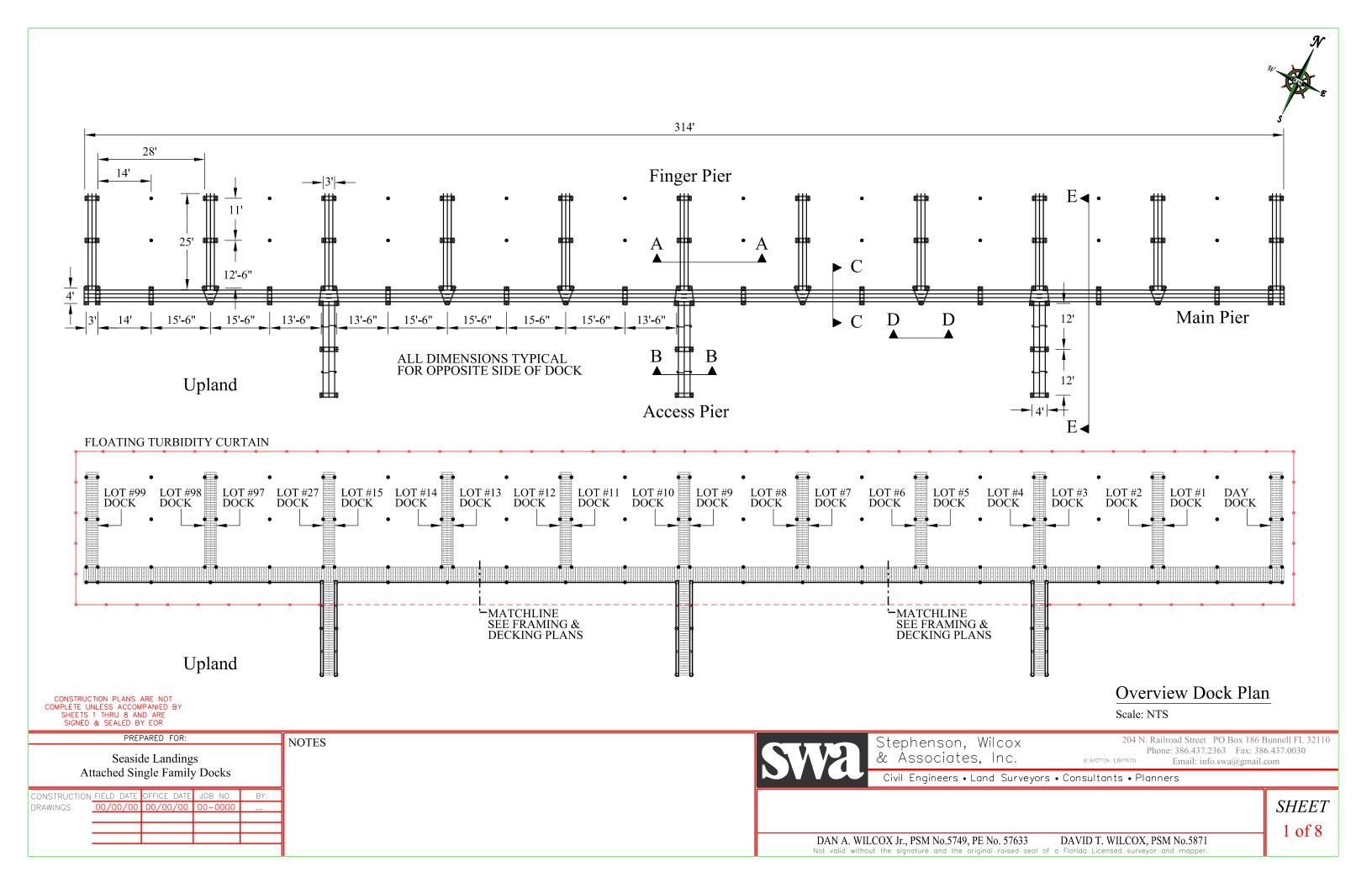
Aerial Map Seaside Landing Marina Flagler County, Florida



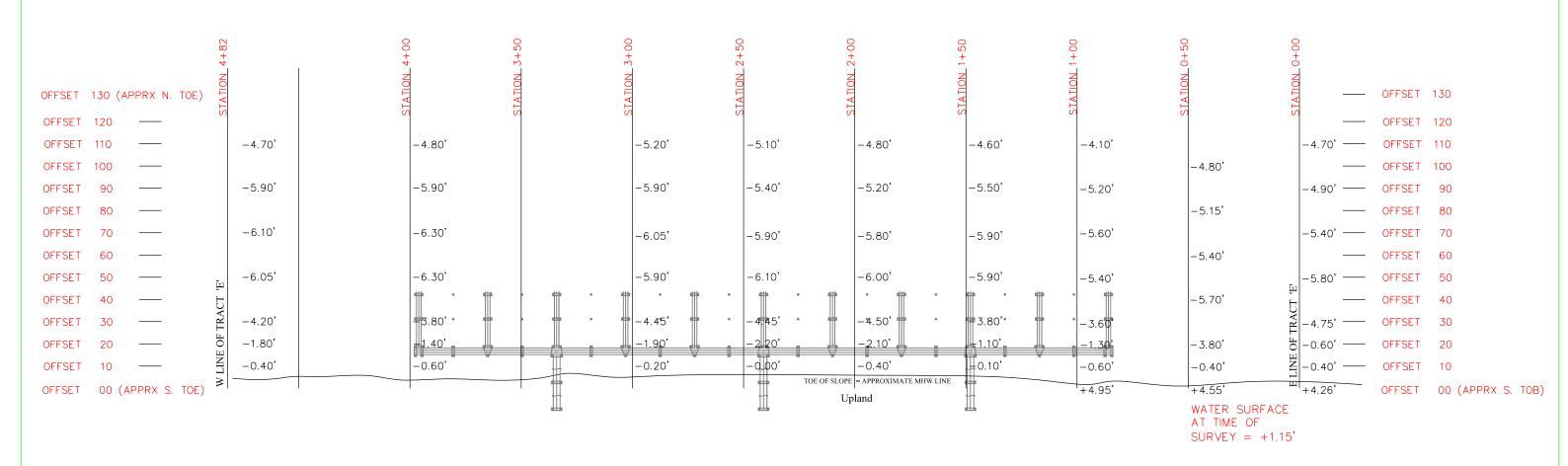


Marina Cross-section Seaside Landing Marina Flagler County, Florida









\*NOTE: TBM IN PALM TREE ELEV.=7.912 (NGVD 1929)

CONSTRUCTION PLANS ARE NOT COMPLETE UNLESS ACCOMPANIED BY SHEETS 1 THRU 8 AND ARE SIGNED & SEALED BY EOR

### PREPARED FOR:

Seaside Landings Attached Single Family Docks

CONSTRUCTION FIELD DATE OFFICE DATE JOB NO. DRAWINGS

#### **NOTES**

1. THE ELEVATION CONVERSION BETWEEN N.A.V.D. 1988 DATUM AND N.G.V.D. 1929 DATUM IS 1.05'.

2. INDICATES ACTUAL WATER DEPTH BELOW MLW -0.72° NAVD88.



Stephenson, Wilcox & Associates, Inc.

204 N. Railroad Street PO Box 186 Bunnell FL 32110 Phone: 386.437.2363 Fax: 386.437.0030 (CA#27726 / LB#7672) Email: info.swa@gmail.com

Actual Water Depths

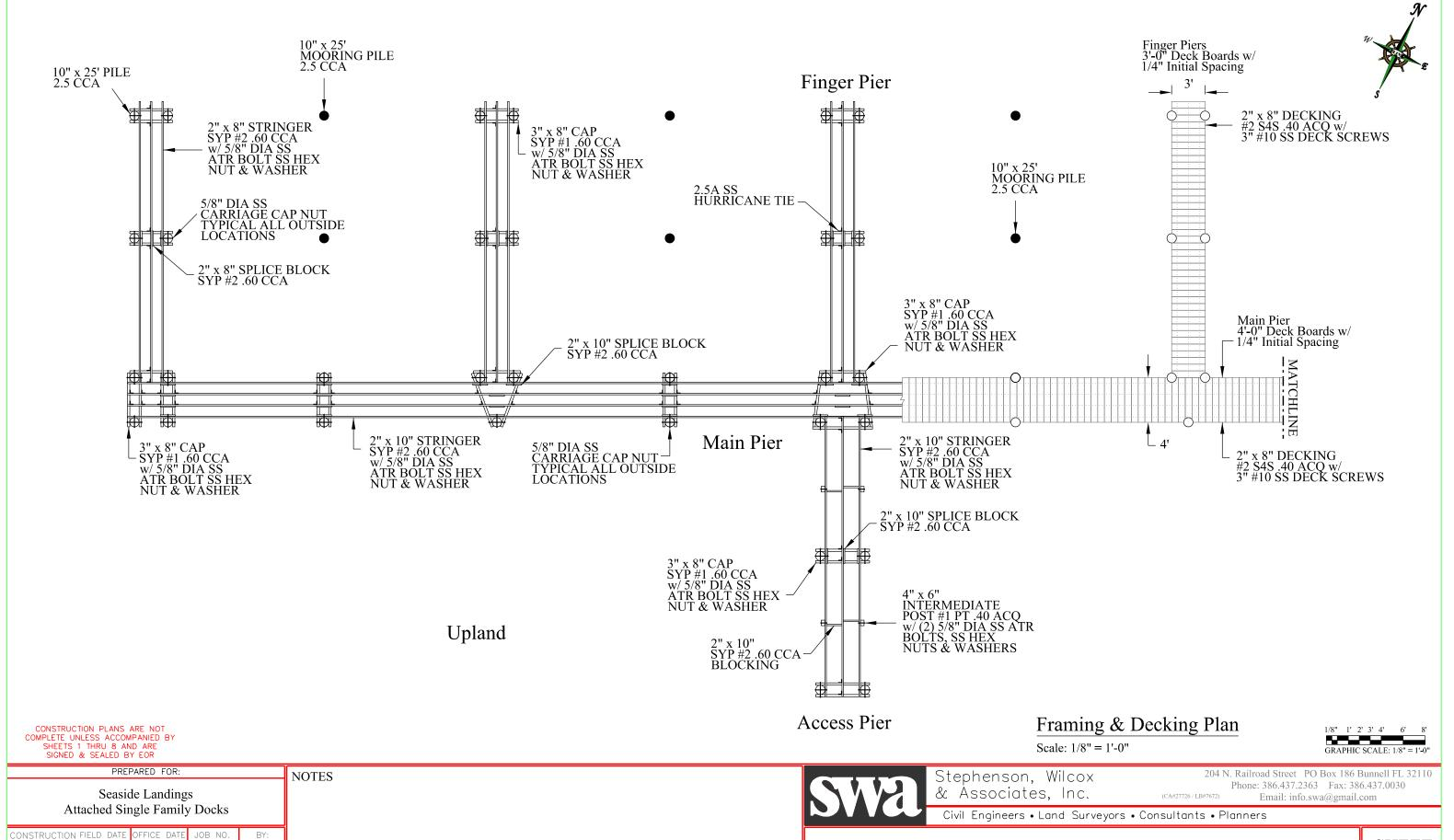
Civil Engineers • Land Surveyors • Consultants • Planners

**SHEET** 2 of 8

DAN A. WILCOX Jr., PSM No.5749, PE No. 57633

DAVID T. WILCOX, PSM No.5871

Scale: NTS



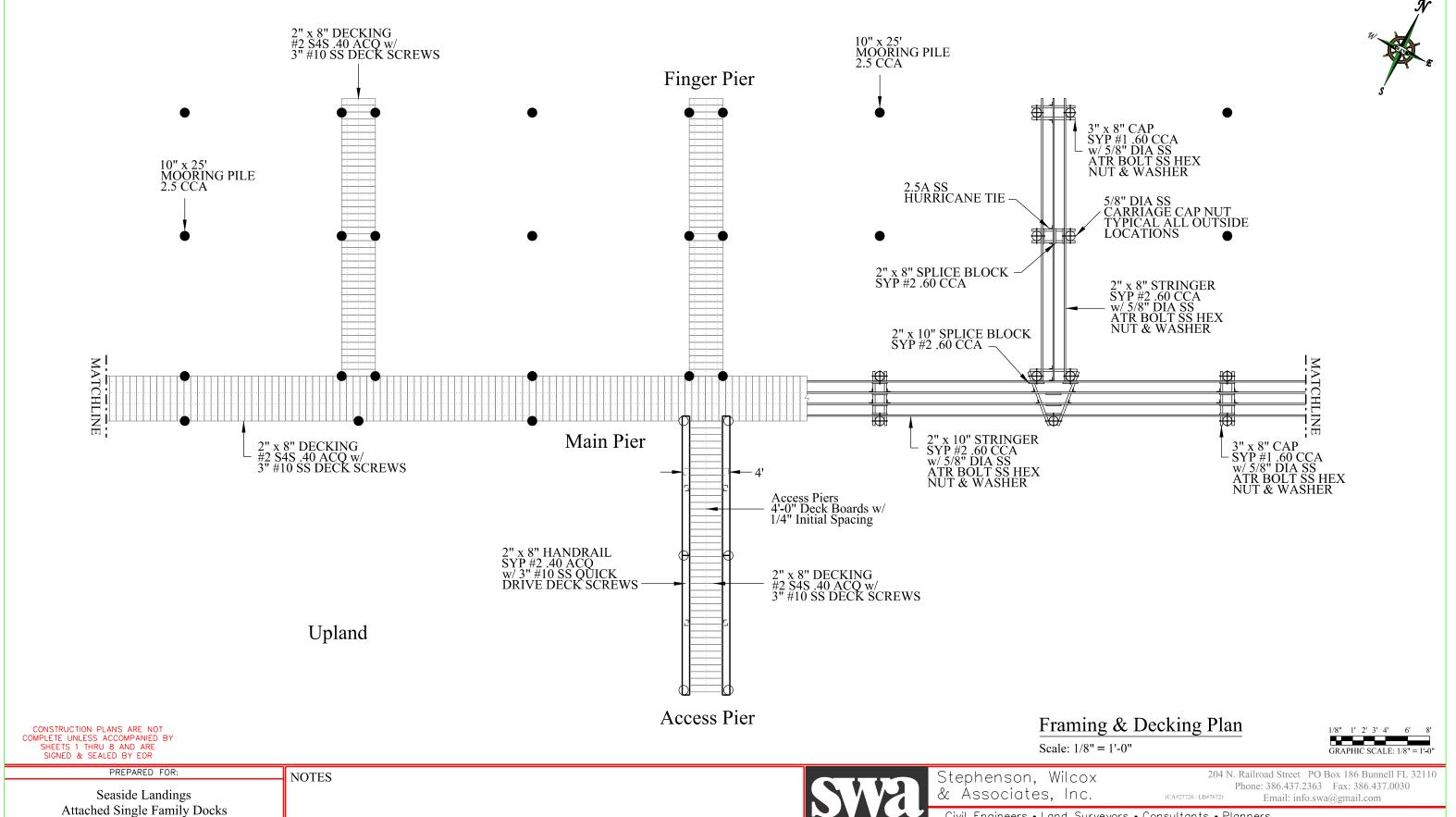
DRAWINGS

DAN A. WILCOX Jr., PSM No.5749, PE No. 57633

Not valid without the signature and the original raised seal of a Florida Licensed surveyor and mapper.

SHEET

3 of 8



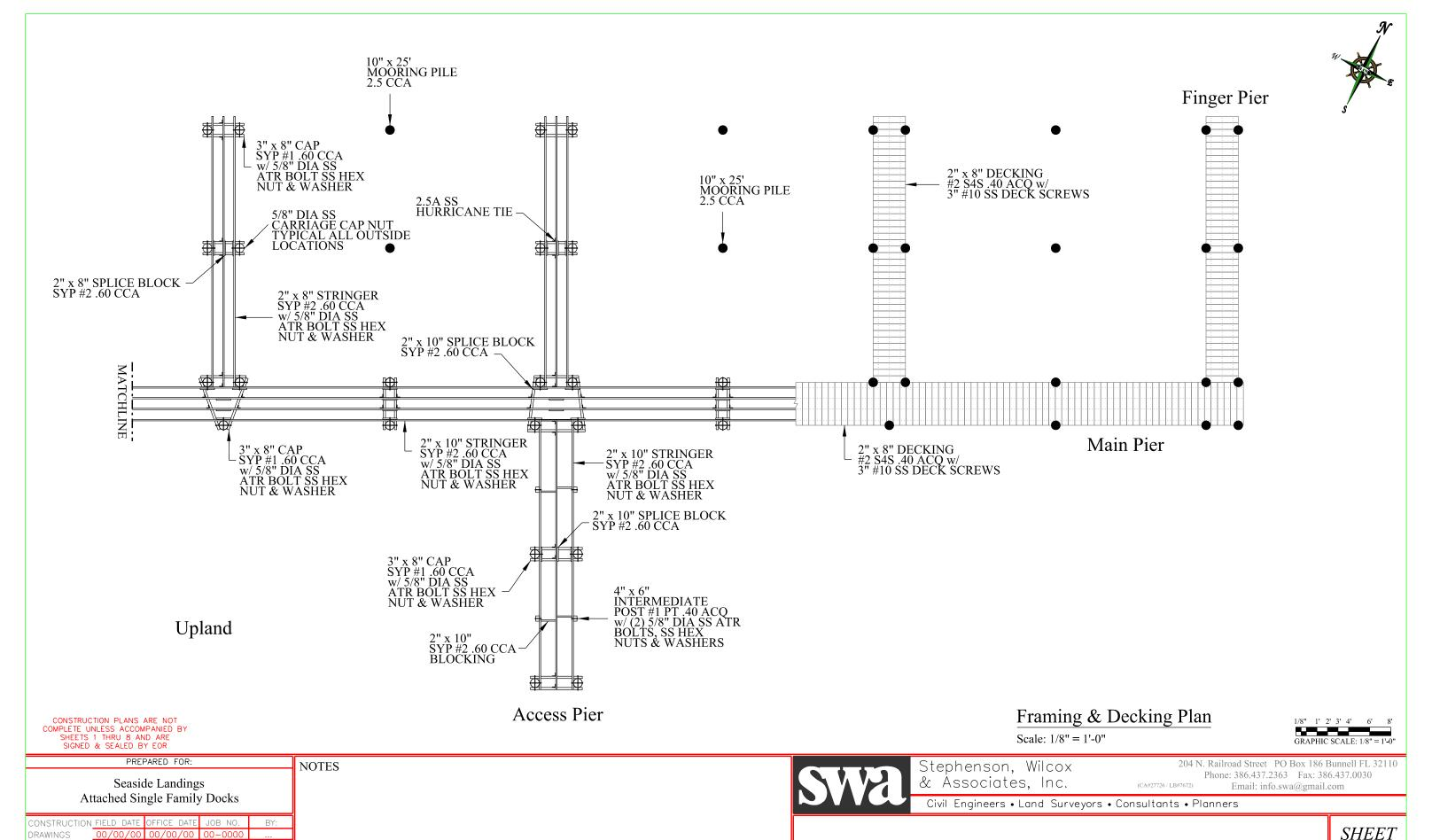
DRAWINGS Not valid without the signature and the original raised seal of a Florida Licensed surveyor and mapp

Civil Engineers • Land Surveyors • Consultants • Planners

**SHEET** 4 of 8

DAN A. WILCOX Jr., PSM No.5749, PE No. 57633

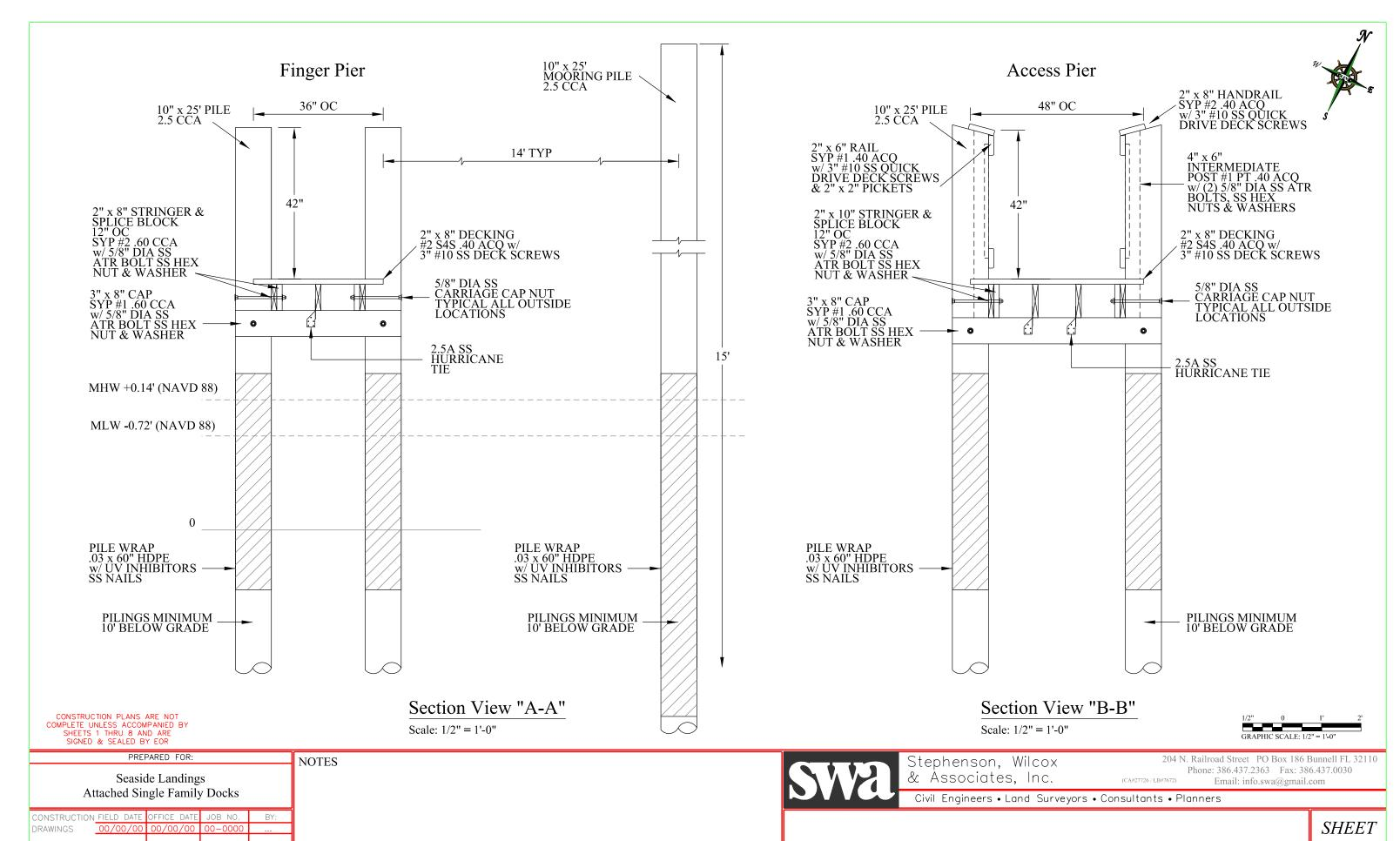
DAVID T. WILCOX, PSM No.5871



DAN A. WILCOX Jr., PSM No.5749, PE No. 57633 DAVID T. WILCOX, PSM No.5871

5 of 8

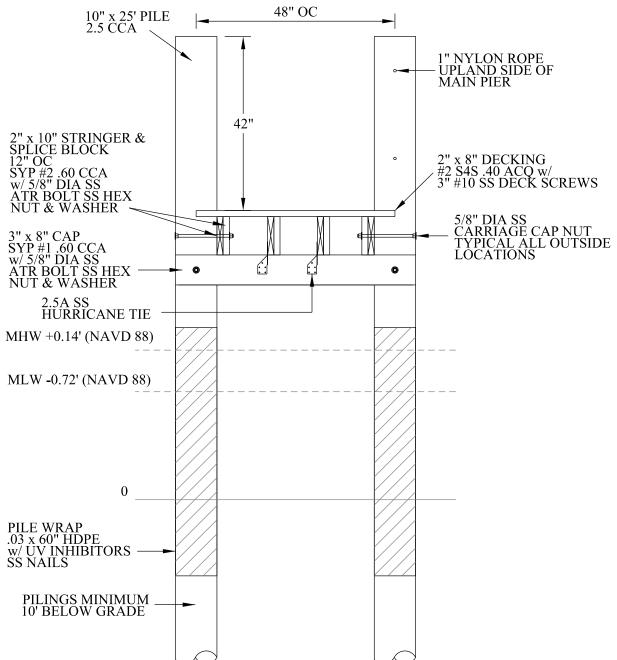
Not valid without the signature and the original raised seal of a Florida Licensed surveyor and mapp



DAN A. WILCOX Jr., PSM No.5749, PE No. 57633 DAVID T. WILCOX, PSM No.5871
Not valid without the signature and the original raised seal of a Florida Licensed surveyor and mapper.

6 of 8

## Main Pier 48" OC



Section View "C-C"

Scale: 1/2" = 1'-0"

CONSTRUCTION PLANS ARE NOT COMPLETE UNLESS ACCOMPANIED BY SHEETS 1 THRU 8 AND ARE SIGNED & SEALED BY EOR

DRAWINGS

CONSTRUCTION FIELD DATE OFFICE DATE JOB NO.

# 10" x 25' PILE 2.5 CCA 1" NYLON ROPE UPLAND SIDE OF MAIN PIER 42" 2" x 8" DECKING #2 S4S .40 ACQ w/ 3" #10 SS DECK SCREWS 2" x 10" STRINGER & SPLICE BLOCK 12" OC SYP #2 .60 CCA w/ 5/8" DIA SS ATR BOLT SS CARRIAGE CAP NUT & WASHER Main Pier 3" x 8" CAP SYP #1 .60 CCA w/ 5/8" DIA SS ATR BOLT SS HEX NUT & WASHER MHW +0.14' (NAVD 88) MLW -0.72' (NAVD 88) PILE WRAP .03 x 60" HDPE w/ UV INHIBITORS – SS NAILS

Finger Pier

Section View "D-D"

Scale: 1/2" = 1'-0"



PREPARED FOR: NOTES Seaside Landings Attached Single Family Docks

PILINGS MINIMUM 10' BELOW GRADE

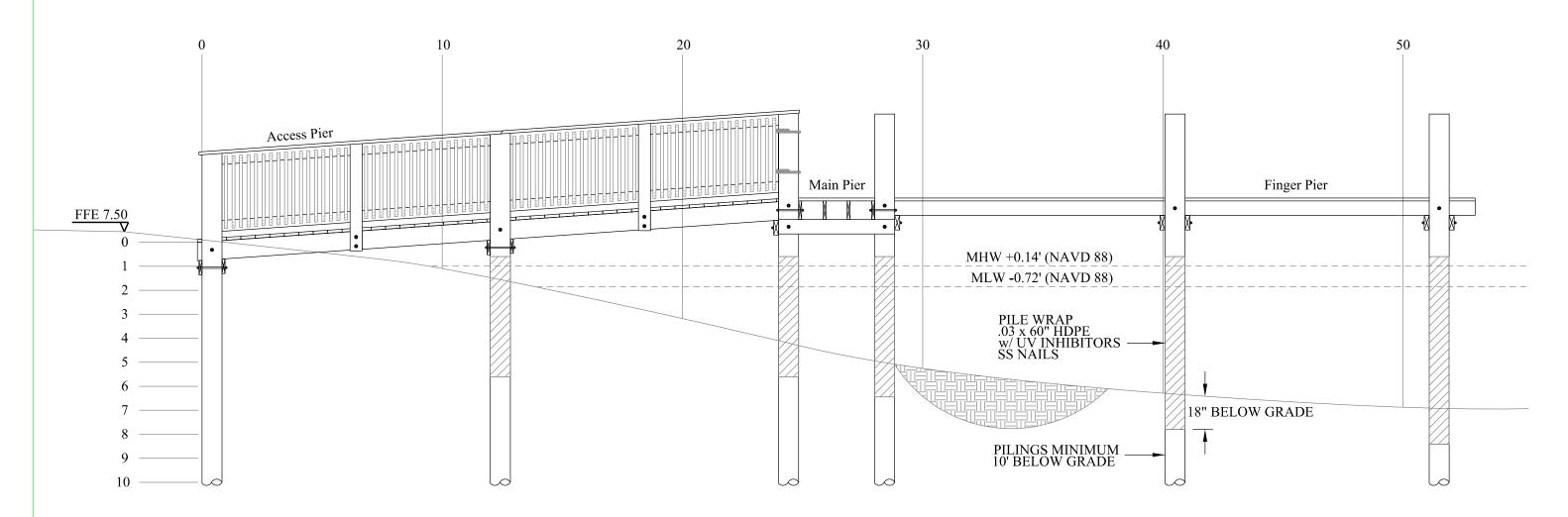
Stephenson, Wilcox & Associates, Inc.

204 N. Railroad Street PO Box 186 Bunnell FL 32110 Phone: 386.437.2363 Fax: 386.437.0030 (CA#27726 / LB#7672) Email: info.swa@gmail.com

Civil Engineers • Land Surveyors • Consultants • Planners

**SHEET** 7 of 8






Section View "E-E"

Scale: 1/4" = 1'-0"

CONSTRUCTION PLANS ARE NOT COMPLETE UNLESS ACCOMPANIED BY SHEETS 1 THRU 8 AND ARE SIGNED & SEALED BY EOR



PREPARED FOR: Seaside Landings Attached Single Family Docks	— NOTES
DNSTRUCTION FIELD DATE OFFICE DATE JOB NO. BY:	
00/00/00 00/00/00 00-0000	

Stephenson, Wilcox & Associates, Inc.

204 N. Railroad Street PO Box 186 Bunnell FL 32110 Phone: 386.437.2363 Fax: 386.437.0030 (CA#27726 / LB#7672) Email: info.swa@gmail.com

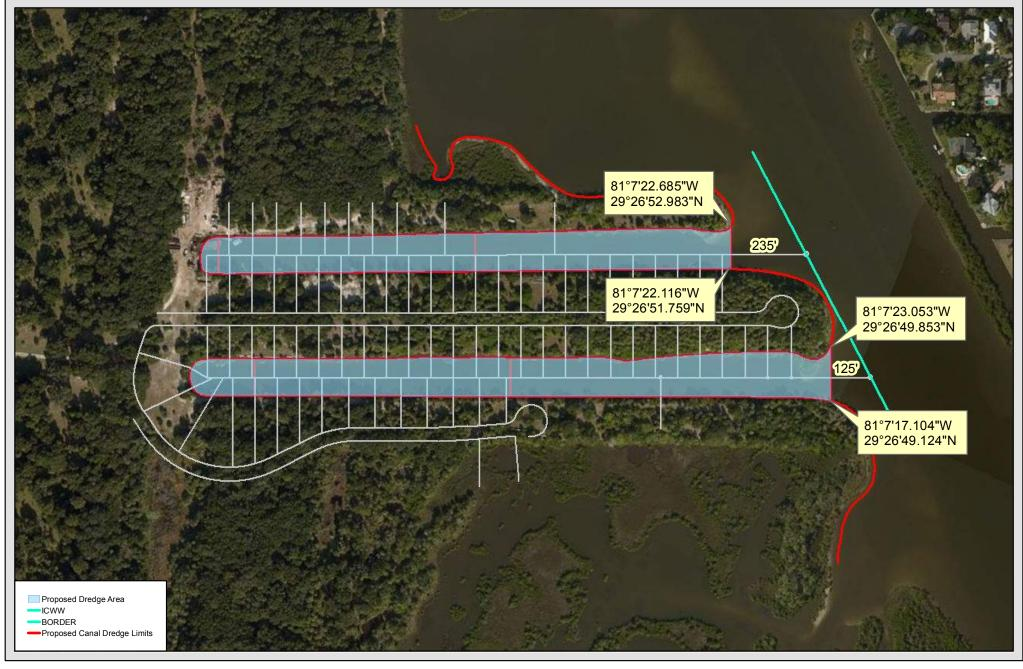
Civil Engineers • Land Surveyors • Consultants • Planners

**SHEET** 8 of 8

DAN A. WILCOX Jr., PSM No.5749, PE No. 57633 Not valid without the signature and the original raised seal of a Florida Licensed surveyor and mapper

DAVID T. WILCOX, PSM No.5871





0 150 300 Feet



Dredging Plan Seaside Landing Flagler County, Florida



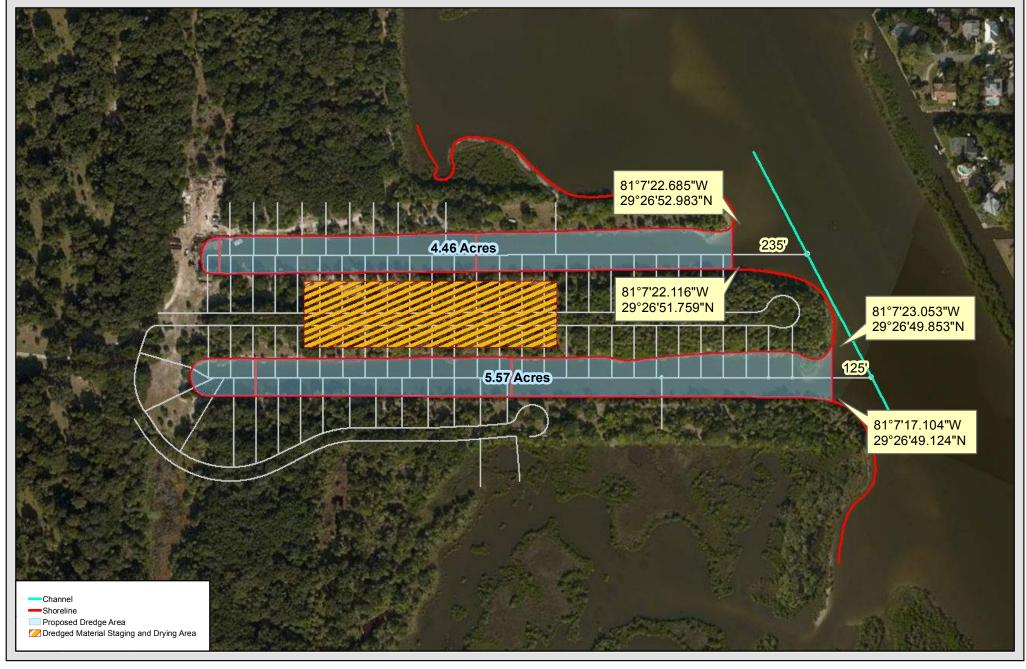


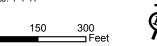
150 300 Feet



Habitat Map Seaside Landing Canal Dredge Flagler County, Florida









Dredging Plan Seaside Landing Flagler County, Florida



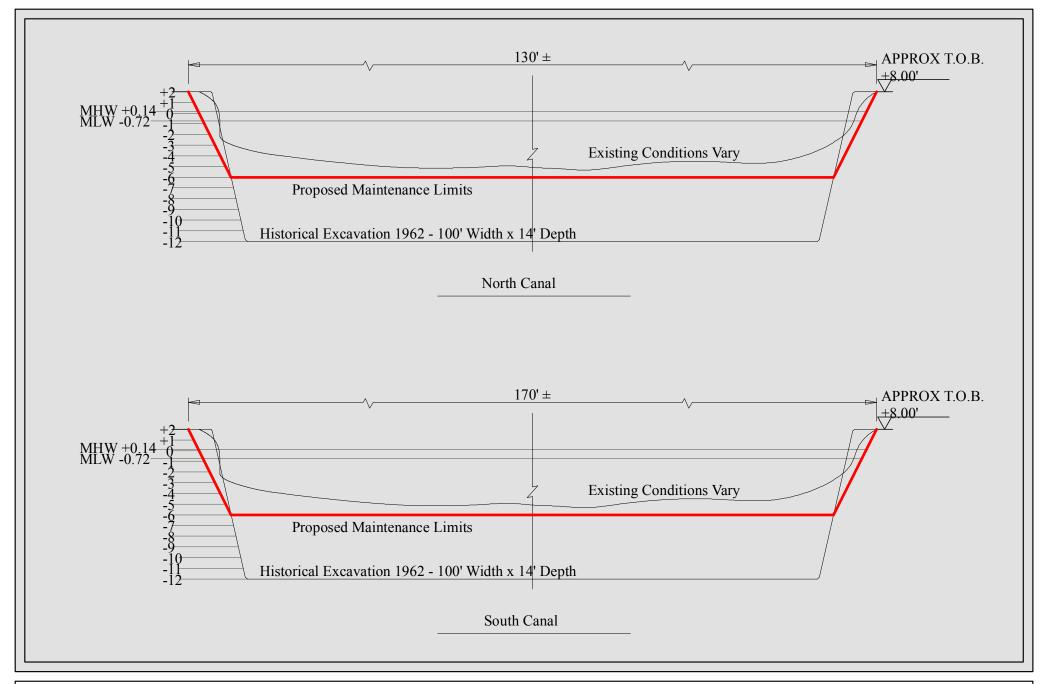


0 150 300 Feet



Impact Map Seaside Landing Canal Dredge Flagler County, Florida

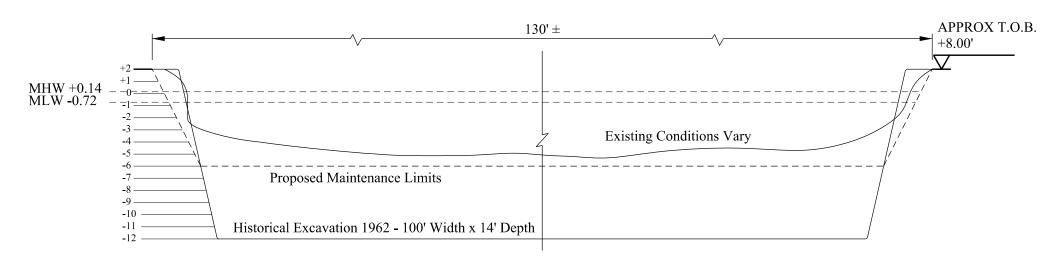




Canal Cross-section
Seaside Landing Canal Dredge
Flagler County, Florida

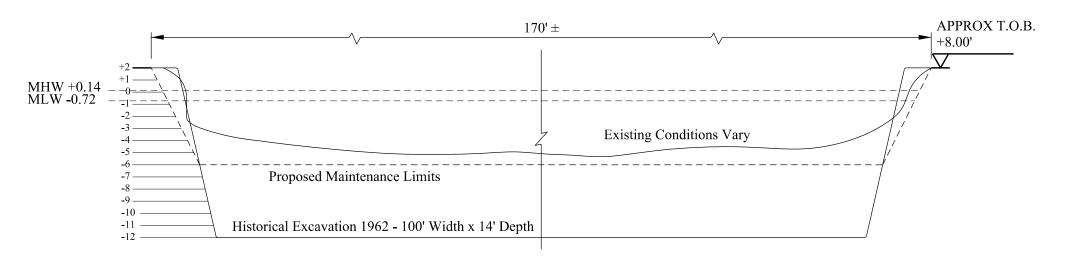








## North Canal - Section 1

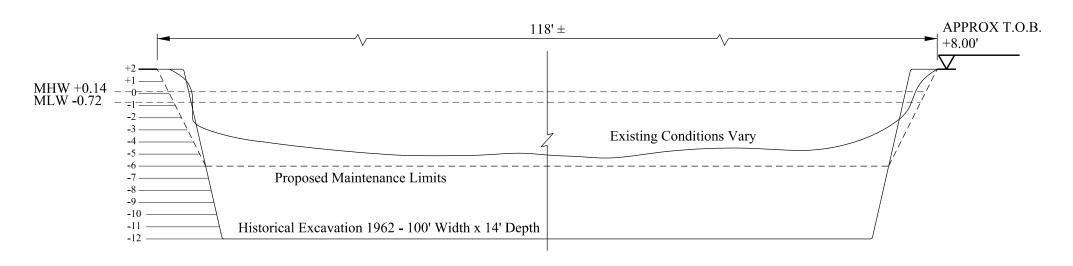


South Canal - Section 4



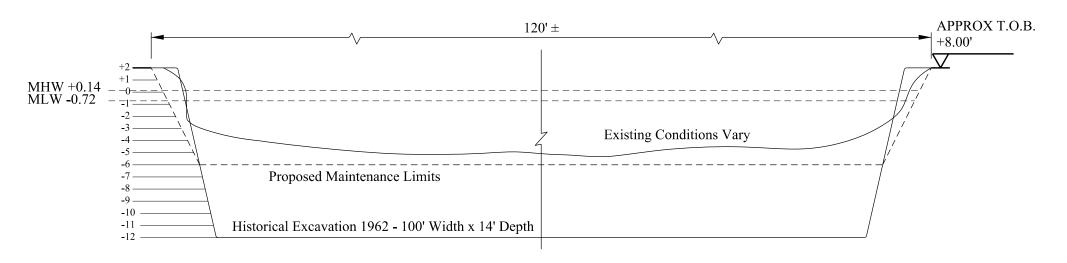
204 N. Railroad Street PO Box 186 Bunnell FL 32110 Phone: 386.437.2363 Fax: 386.437.0030 Email: info.swa@gmail.com






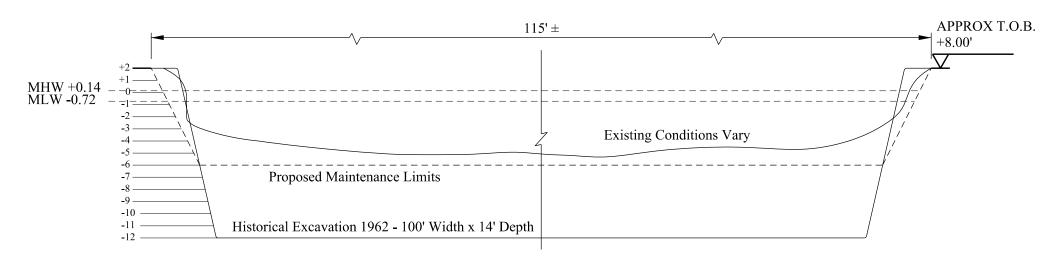


## North Canal - Section 2



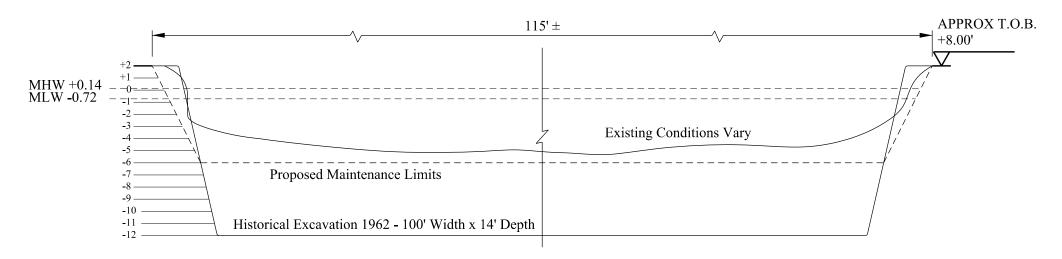
South Canal - Section 5







## North Canal - Section 3

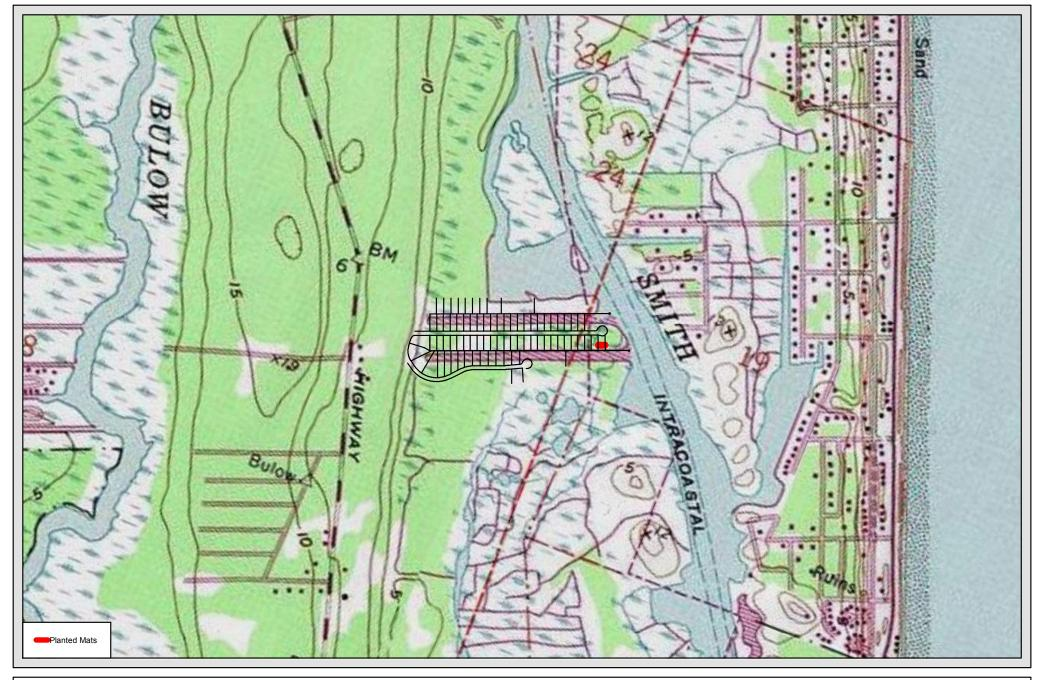


South Canal - Section 6



204 N. Railroad Street PO Box 186 Bunnell FL 32110 Phone: 386.437.2363 Fax: 386.437.0030 Email: info.swa@gmail.com

**SHEET** 3 of 3





0 500 1,000 Feet



Quadrange Map Seaside Landing Lot 55 Flagler County, Florida





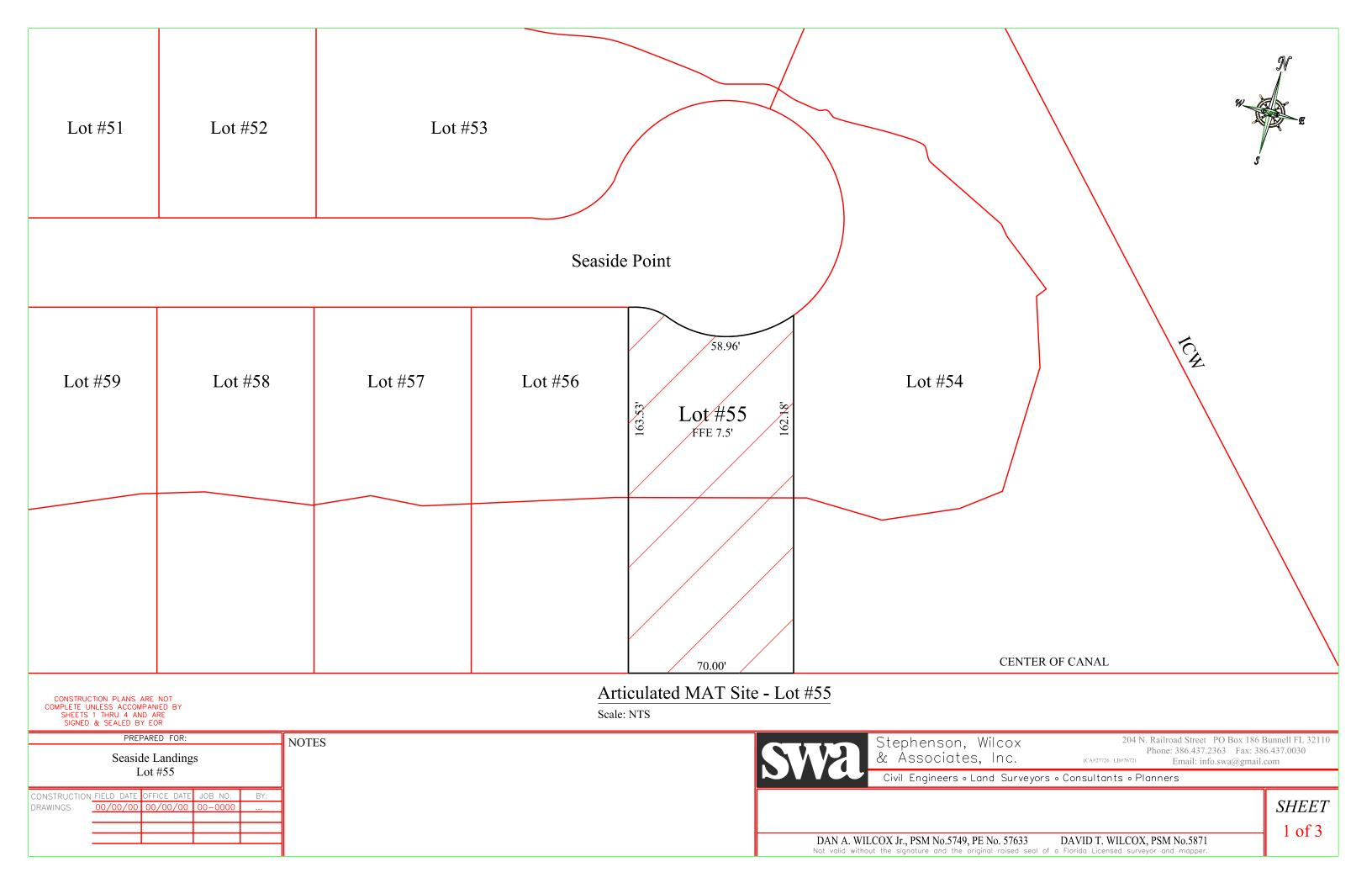
25 50 Feet

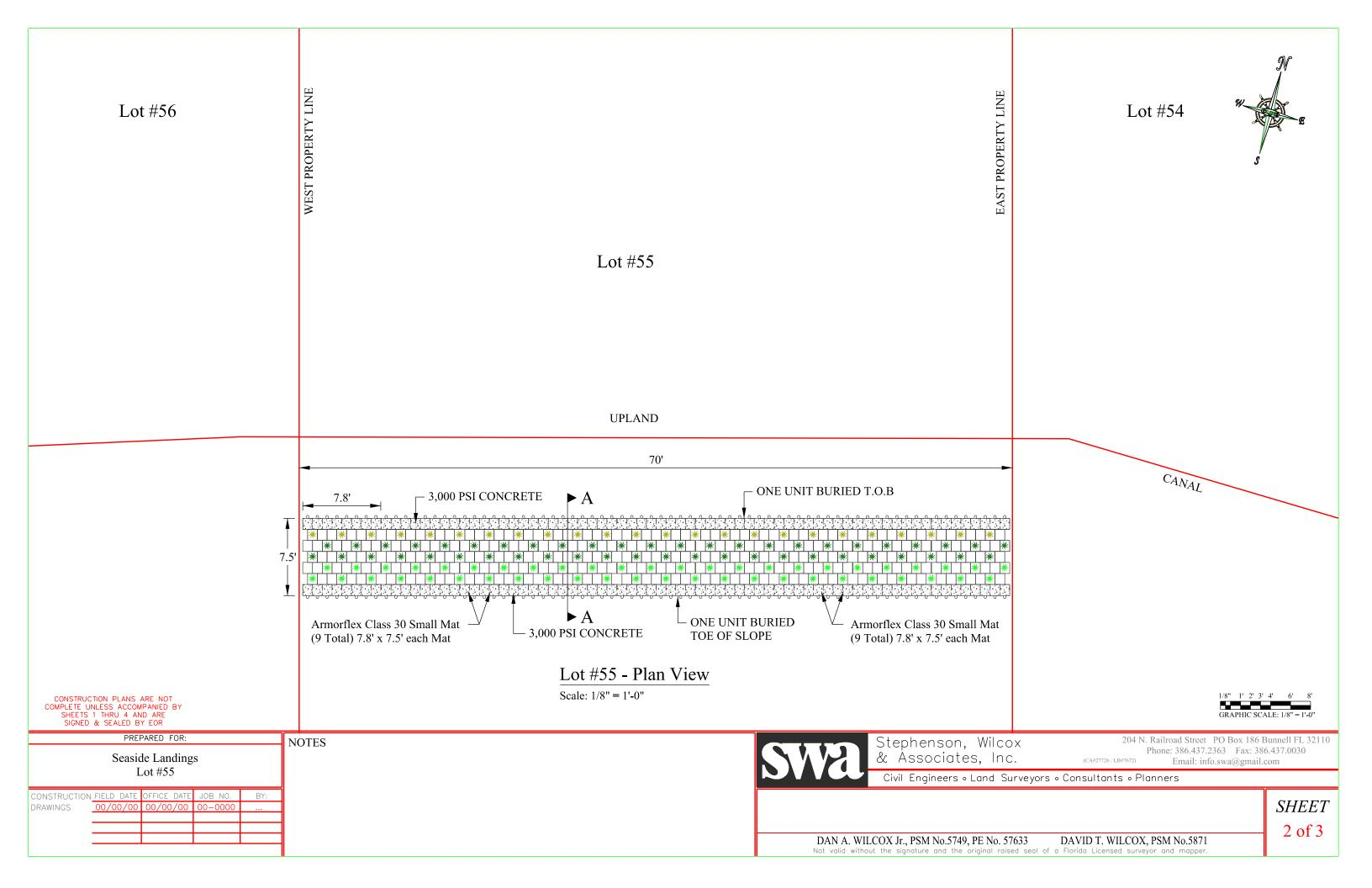


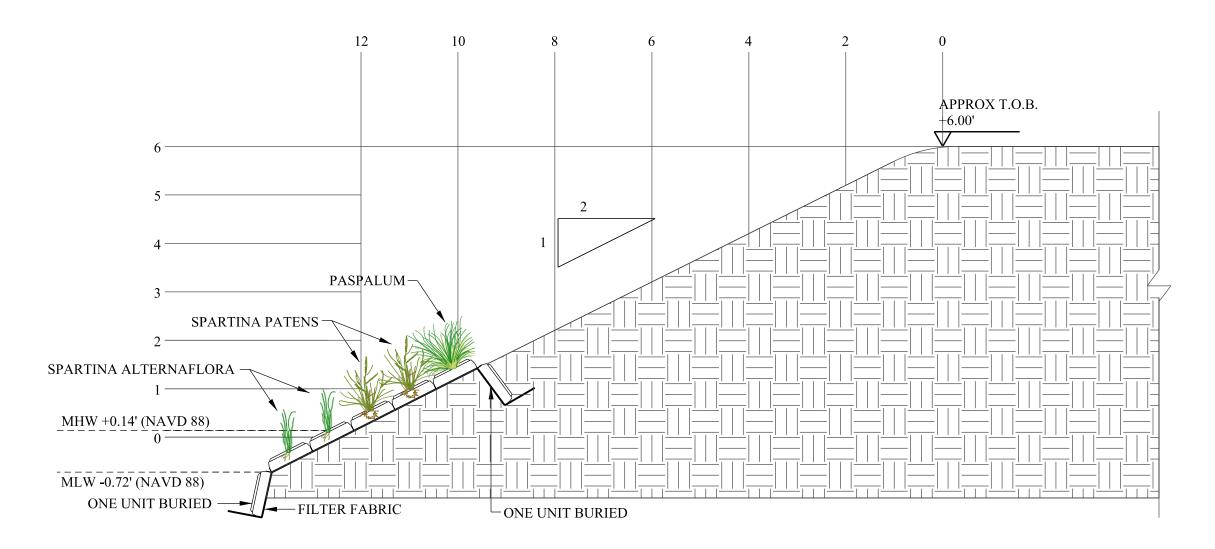
Aerial Map Seaside Landing Lot 55 Flagler County, Florida



WWW.ATLANTICECO.COM 904-347-9133 | jody@atlanticeco.com 217 Gallicia Ave | St. Augustine, FL 32086







Lot #55 - Shoreline Stabilization Section "A-A"

Scale: 1/2" = 1'-0"

CONSTRUCTION PLANS ARE NOT COMPLETE UNLESS ACCOMPANIED BY SHEETS 1 THRU 4 AND ARE SIGNED & SEALED BY EOR



