APPROVED JURISDICTIONAL DETERMINATION FORM **U.S. Army Corps of Engineers**

This form should be completed by following the instructions provided in Section IV of the JD Form Instructional Guidebook.

SECTION I –	BACKGROUND	INFORMATION:

A.	REPORT COMPLETION DATE FOR APPROVED JURISDICTIONAL DETERMINATION (JD): 10 February 2016
B.	DISTRICT OFFICE, FILE NAME, AND NUMBER: Jacksonville; Bulkhead Timber Partnership; SAJ-1994-02480
C.	PROJECT LOCATION AND BACKGROUND INFORMATION:
	State: Florida County/parish/borough: Duval City: Jacksonville Center coordinates of site (lat/long in degree decimal format) – Latitude: 30.261798° Longitude: -81.530411°
D.	REVIEW PERFORMED FOR SITE EVALUATION (CHECK ALL THAT APPLY):
	 ✓ Office (Desk) Determination Date: 9 February 2016 - Corps ✓ Field Determination Date(s): 15 December 2015 - Ecological Agent
SEC	CTION II – SUMMARY OF FINDINGS:
Α.	RHA SECTION 10 DETERMINATION OF JURISDICTION.
	re are no "navigable waters of the U.S." within Rivers and Harbors Act (RHA) jurisdiction (as defined by 33 CFR part 329) in the review in [Required] Waters subject to the ebb and flow of the tide Waters are presently used, have been used in the past, or may be susceptible for use to transport interstate or foreign commerce. Explain:
В. (CWA SECTION 404 DETERMINATION OF JURISDICTION
The	re are "waters of the U.S." within Clean Water Act (CWA) jurisdiction (as defined by 33 CFR part 328) in the review area. [Required]
	1. Waters of the U.S. a. Indicate presence of waters of U.S. in review area (check all that apply): TNWs, including territorial seas Wetlands adjacent to TNWs Relatively permanent waters² (RPWs) that flow directly or indirectly into TNWs Non-RPWs that flow directly or indirectly into TNWs Wetlands directly abutting RPWs that flow directly or indirectly into TNWs Wetlands adjacent to but not directly abutting RPWs that flow directly or indirectly into TNWs Wetlands adjacent to non-RPWs that flow directly or indirectly into TNWs Impoundments of jurisdictional waters Isolated (interstate or intrastate) waters, including isolated wetlands
	 Identify (estimate) size of waters of the U.S. in the review area: Non-wetland waters: N/A Wetlands: 2.2 acres
	c. Limits (boundaries) of jurisdiction based on: 1987 Delineation Manual Elevation of established OHWM (if known):

Boxes checked below shall be supported by completing the appropriate sections in Section III below.
 For purposes of this form, an RPW is defined as a tributary that is not a TNW and that typically flows year-round or has continuous flow at least "seasonally" (e.g., typically 3 months).

- Non-regulated waters/wetlands (check if applicable):³ 2.
 - Potentially jurisdictional waters and/or wetlands were assessed within the review area and determined to be not jurisdictional. Explain: Ephemeral, early successional vegetative community resulting from recent silviculture harvesting, which created a depression area that collected stormwater and contiguous surface water flow. This system is physically, topographically, chemically, and biologically isolated from other waters of the United States. The system is bordered by a 4-lane roadway and associated commercial development; a cleared and maintained upland/xeric power line easement; and, upland planted pine (pine plantation).

SECTION III - CWA ANALYSIS:

A. TNWs AND WETLANDS ADJACENT TO TNWs

The agencies will assert jurisdiction over TNWs and wetlands adjacent to TNWs. If the aquatic resource is a TNW, complete Section III.A.1 and Section III.D.1. only; if the aquatic resource is a wetland adjacent to a TNW, complete Sections III.A.1 and 2 and Section III.D.1.; otherwise, see Section III.B below.

- Identify TNW: N/A
- Wetland adjacent to TNW: N/A

B. CHARACTERISTICS OF TRIBUTARY (THAT IS NOT A TNW) AND ITS ADJACENT WETLANDS (IF ANY):

This section summarizes information regarding characteristics of the tributary and its adjacent wetlands, if any, and it helps determine whether or not the standards for jurisdiction established under Rapanos have been met.

The agencies will assert jurisdiction over non-navigable tributaries of TNWs where the tributaries are "relatively permanent waters" (RPWs), i.e. tributaries that typically flow year-round or have continuous flow at least seasonally (e.g., typically 3 months). A wetland that directly abuts an RPW is also jurisdictional. If the aquatic resource is not a TNW, but has year-round (perennial) flow, skip to Section III.D.2. If the aquatic resource is a wetland directly abutting a tributary with perennial flow, skip to Section III.D.4.

A wetland that is adjacent to but that does not directly abut an RPW requires a significant nexus evaluation. Corps districts and EPA regions will include in the record any available information that documents the existence of a significant nexus between a relatively permanent tributary that is not perennial (and its adjacent wetlands if any) and a traditional navigable water, even though a significant nexus finding is not required as a matter of law.

If the waterbody⁴ is not an RPW, or a wetland directly abutting an RPW, a JD will require additional data to determine if the waterbody has a significant nexus with a TNW. If the tributary has adjacent wetlands, the significant nexus evaluation must consider the tributary in combination with all of its adjacent wetlands. This significant nexus evaluation that combines, for analytical purposes, the tributary and all of its adjacent wetlands is used whether the review area identified in the JD request is the tributary, or its adjacent wetlands, or both. If the JD covers a tributary with adjacent wetlands, complete Section III.B.1 for the tributary, Section III.B.2 for any onsite wetlands, and Section III.B.3 for all wetlands adjacent to that tributary, both onsite and offsite. The determination whether a significant nexus exists is determined in Section III.C below.

Characteristics of non-TNWs that flow directly or indirectly into TNW

(i) General Area Conditions: Watershed size: Pick List Drainage area: Pick List Average annual rainfall: inches Average annual snowfall: inches

(ii) Physical Characteristics:

(a) Relationship with TNW:

☐ Tributary flows directly into TNW.

Tributary flows through Pick List tributaries before entering TNW.

Project waters are Pick List river miles from TNW. Project waters are Pick List river miles from RPW.

Project waters are Pick List aerial (straight) miles from TNW.

Project waters are Pick List aerial (straight) miles from RPW. Project waters cross or serve as state boundaries. Explain:

³ Supporting documentation is presented in Section III.F.

⁴ Note that the Instructional Guidebook contains additional information regarding swales, ditches, washes, and erosional features generally and in the arid West

		Identify flow route to TNW ⁵ : Tributary stream order, if known:
	(b)	General Tributary Characteristics (check all that apply): Tributary is: Natural Artificial (man-made). Explain: Manipulated (man-altered). Explain:
		Tributary properties with respect to top of bank (estimate): Average width: feet Average depth: feet Average side slopes: Pick List.
		Primary tributary substrate composition (check all that apply): Silts Sands Concrete Cobbles Gravel Muck Bedrock Vegetation Type/% cover: Other – Explain:
		Tributary condition/stability [e.g., highly eroding, sloughing banks]. Explain: Presence of run/riffle/pool complexes. Explain: Tributary geometry: Pick List Tributary gradient (approximate average slope): %
	(c)	Flow: Tributary provides for: Pick List Estimate average number of flow events in review area/year: Pick List Describe flow regime: Other information on duration and volume: Surface flow is: Pick List. Characteristics:
		Subsurface flow: Pick List. Explain findings: Dye (or other) test performed:
		Tributary has (check all that apply): Bed and banks OHWM ⁶ (check all indicators that apply): clear, natural line impressed on the bank changes in the character of soil shelving vegetation matted down, bent, or absent leaf litter disturbed or washed away sediment deposition water staining other (list): Discontinuous OHWM. ⁷ Explain:
		If factors other than the OHWM were used to determine lateral extent of CWA jurisdiction (check all that apply): High Tide Line indicated by:
(iii)	Cha	mical Characteristics: racterize tributary (e.g., water color is clear, discolored, oily film; water quality; general watershed characteristics, etc.). Explain: ntify specific pollutants, if known:

⁵ Flow route can be described by identifying, e.g., tributary a, which flows through the review area, to flow into tributary b, which then flows into TNW.

⁶A natural or man-made discontinuity in the OHWM does not necessarily sever jurisdiction (e.g., where the stream temporarily flows underground, or where the OHWM has been removed by development or agricultural practices). Where there is a break in the OHWM that is unrelated to the waterbody's flow regime (e.g., flow over a rock outcrop or through a culvert), the agencies will look for indicators of flow above and below the break.

⁷Ibid.

			ogical Characteristics. Characteristics Charac	teristics (type, average wich ristics: es. Explain findings: lain findings: -sensitive species. Explain	lth):	
2.	Chara	ictei	ristics of wetlands adjacent	to non-TNW that flow dir	ectly or indirectly into TNW	
			Sical Characteristics: General Wetland Character Properties: Wetland size: Wetland type. Explain Wetland quality. Expl Project wetlands cross or se	res n: ain:	Explain: .	
	((b)	General Flow Relationship Flow is: Pick List. Explain			
			Surface flow is: Pick List Characteristics:			
			Subsurface flow: Pick List Dye (or other) test			
	(((c)	Wetland Adjacency Determine Directly abutting Discrete wetland has been been been been been been been bee	nydrologic connection. Extion. Explain:	plain:	
	((d)	Proximity (Relationship) to Project wetlands are Pick Lipering Pick Pick Pick Pick Pick Pick Pick Pick	List river miles from TNW aerial (straight) miles fr	om TNW.	
	Č	Chai	mical Characteristics: racterize wetland system (e characteristics; etc.). Expl tify specific pollutants, if k	lain:	own, oil film on surface; water qu	nality; general watershed
	(iii) E [[[ogical Characteristics. We Riparian buffer. Characte Vegetation type/percent of Habitat for: Federally Listed specie Fish/spawn areas. Expl Other environmentally Aquatic/wildlife divers	ristics (type, average widtlover. Explain: es. Explain findings: lain findings: -sensitive species. Explain	n):	
3.	A	All v	ristics of all wetlands adjac wetland(s) being considered roximately () acres	d in the cumulative analysi		
	F	For 6	each wetland, specify the fo	ollowing:		
			Directly abuts? (Y/N)	Size (in acres)	Directly abuts? (Y/N)	Size (in acres)

Summarize overall biological, chemical and physical functions being performed:

C. SIGNIFICANT NEXUS DETERMINATION

A significant nexus analysis will assess the flow characteristics and functions of the tributary itself and the functions performed by any wetlands adjacent to the tributary to determine if they significantly affect the chemical, physical, and biological integrity of a TNW. For each of the following situations, a significant nexus exists if the tributary, in combination with all of its adjacent wetlands, has more than a speculative or insubstantial effect on the chemical, physical, and/or biological integrity of a TNW. Considerations when evaluating significant nexus include, but are not limited to the volume, duration, and frequency of the flow of water in the tributary and its proximity to a TNW, and the functions performed by the tributary and all its adjacent wetlands. It is not appropriate to determine significant nexus based solely on any specific threshold of distance (e.g. between a tributary and its adjacent wetland or between a tributary and the TNW). Similarly, the fact an adjacent wetland lies within or outside of a floodplain is not solely determinative of significant nexus.

Draw connections between the features documented and the effects on the TNW, as identified in the *Rapanos* Guidance and discussed in the Instructional Guidebook. Factors to consider include, for example:

- Does the tributary, in combination with its adjacent wetlands (if any), have the capacity to carry pollutants or flood waters to TNWs, or to reduce the amount of pollutants or flood waters reaching a TNW?
- Does the tributary, in combination with its adjacent wetlands (if any), provide habitat and lifecycle support functions for fish and other species, such as feeding, nesting, spawning, or rearing young for species that are present in the TNW?
- Does the tributary, in combination with its adjacent wetlands (if any), have the capacity to transfer nutrients and organic carbon that support downstream foodwebs?
- Does the tributary, in combination with its adjacent wetlands (if any), have other relationships to the physical, chemical, or biological integrity of the TNW?

Note: the above list of considerations is not inclusive and other functions observed or known to occur should be documented below:

- 1. Significant nexus findings for non-RPW that has no adjacent wetlands and flows directly or indirectly into TNWs. Explain findings of presence or absence of significant nexus below, based on the tributary itself, then go to Section III.D:
- 2. Significant nexus findings for non-RPW and its adjacent wetlands, where the non-RPW flows directly or indirectly into TNWs. Explain findings of presence or absence of significant nexus below, based on the tributary in combination with all of its adjacent wetlands, then go to Section III.D:
- 3. Significant nexus findings for wetlands adjacent to an RPW but that do not directly abut the RPW. Explain findings of presence or absence of significant nexus below, based on the tributary in combination with all of its adjacent wetlands, then go to Section III.D:

D. DETERMINATIONS OF JURISDICTIONAL FINDINGS - THE SUBJECT WATERS/WETLANDS ARE (CHECK ALL THAT

API	PLY):
1.	TNWs and Adjacent Wetlands. Check all that apply and provide size estimates in review area: TNWs: linear feet width (ft), Or, acres Wetlands adjacent to TNWs: acres
2.	RPWs that flow directly or indirectly into TNWs. Tributaries of TNWs where tributaries typically flow year-round are jurisdictional. Provide data and rationale indicating that tributary is perennial: Tributaries of TNW where tributaries have continuous flow "seasonally" (e.g., typically three months each year) are jurisdictional. Data supporting this conclusion is provided at Section III.B. Provide rationale indicating that tributary flows seasonally: Provide estimates for jurisdictional waters in the review area (check all that apply):
	☐ Tributary waters: linear feet width (ft) ☐ Other non-wetland waters: acres Identify type(s) of waters:
3.	Non-RPWs ⁸ that flow directly or indirectly into TNWs. Waterbody that is not a TNW or an RPW, but flows directly or indirectly into a TNW, and it has a significant nexus with a TNW is jurisdictional. Data supporting this conclusion is provided at Section III.C.

Provide estimates for jurisdictional waters within the review area (check all that apply):

acres

width (ft)

linear feet

Tributary waters:

Other non-wetland waters:

Identify type(s) of waters:

⁸See Footnote # 3.

4.	Wetlands directly abutting an RPW that flow directly or indirectly into TNWs. Wetlands directly abut RPW and thus are jurisdictional as adjacent wetlands. Wetlands directly abutting an RPW where tributaries typically flow year-round. Provide data and rationale indicating that tributary is perennial in Section III.D.2, above. Provide rationale indicating that wetland is directly abutting an RPW:
	■ Wetlands directly abutting an RPW where tributaries typically flow "seasonally". Provide data indicating that tributary is seasonal in Section III.B and rationale in Section III.D.2, above. Provide rationale indicating that wetland is directly abutting an RPW:
	Provide acreage estimates for jurisdictional wetlands in the review area: acres
5.	Wetlands adjacent to but not directly abutting an RPW that flow directly or indirectly into TNWs. Wetlands that do not directly abut an RPW, but when considered in combination with the tributary to which they are adjacent and with similarly situated adjacent wetlands, have a significant nexus with a TNW are jurisidictional. Data supporting this conclusion is provided at Section III.C.
	Provide acreage estimates for jurisdictional wetlands in the review area: acres
6.	Wetlands adjacent to non-RPWs that flow directly or indirectly into TNWs. Wetlands adjacent to such waters, and have when considered in combination with the tributary to which they are adjacent and with similarly situated adjacent wetlands, have a significant nexus with a TNW are jurisdictional. Data supporting this conclusion is provided at Section III.C.
	Provide estimates for jurisdictional wetlands in the review area: acres
7.	Impoundments of jurisdictional waters. ⁹ As a general rule, the impoundment of a jurisdictional tributary remains jurisdictional. Demonstrate that impoundment was created from "waters of the U.S.," or Demonstrate that water meets the criteria for one of the categories presented above (1-6), or Demonstrate that water is isolated with a nexus to commerce (see E below).
OR ALI	DLATED [INTERSTATE OR INTRA-STATE] WATERS, INCLUDING ISOLATED WETLANDS, THE USE, DEGRADATION DESTRUCTION OF WHICH COULD AFFECT INTERSTATE COMMERCE, INCLUDING ANY SUCH WATERS (CHECK L THAT APPLY): 10 which are or could be used by interstate or foreign travelers for recreational or other purposes. from which fish or shellfish are or could be taken and sold in interstate or foreign commerce. which are or could be used for industrial purposes by industries in interstate commerce. Interstate isolated waters. Explain: Other factors. Explain:
Ide	ntify water body and summarize rationale supporting determination:
Pro	vide estimates for jurisdictional waters in the review area (check all that apply): Tributary waters: linear feet width (ft) Other non-wetland waters: acres Identify type(s) of waters: Wetlands: acres
	N-JURISDICTIONAL WATERS, INCLUDING WETLANDS (CHECK ALL THAT APPLY): If potential wetlands were assessed within the review area, these areas did not meet the criteria in the 1987 Corps of Engineers Wetland Delineation Manual and/or appropriate Regional Supplements. Review area included isolated waters with no substantial nexus to interstate (or foreign) commerce. Prior to the Jan 2001 Supreme Court decision in "SWANCC," the review area would have been regulated based solely on the "Migratory Bird Rule" (MBR). Waters do not meet the "Significant Nexus" standard, where such a finding is required for jurisdiction. Explain: Other: (explain, if not covered above):

E.

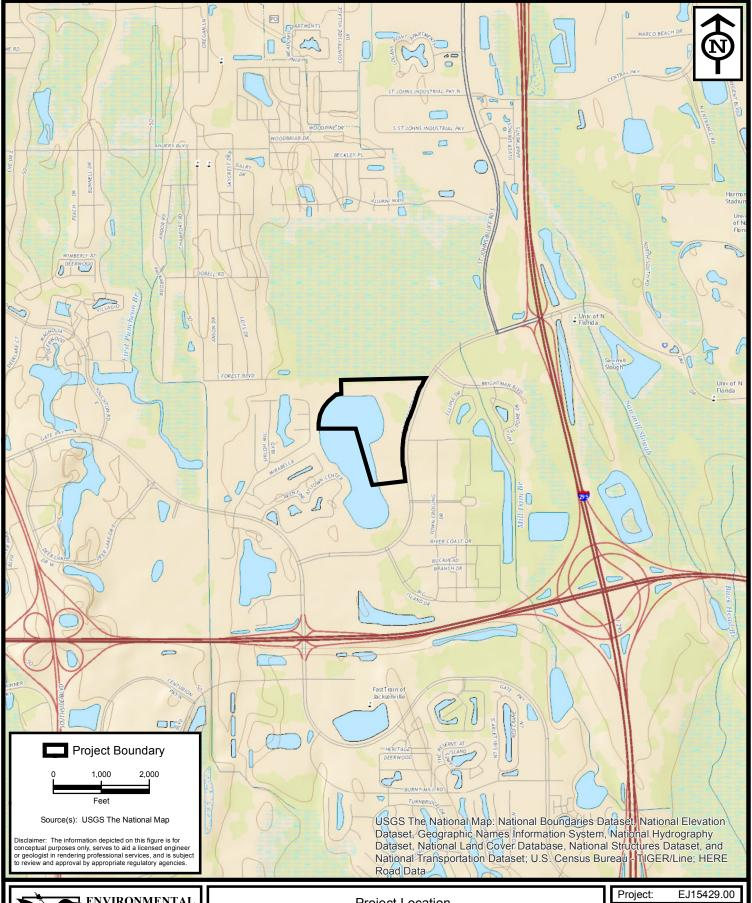
F.

⁹ To complete the analysis refer to the key in Section III.D.6 of the Instructional Guidebook.

¹⁰ Prior to asserting or declining CWA jurisdiction based solely on this category, Corps Districts will elevate the action to Corps and EPA HQ for review consistent with the process described in the Corps/EPA Memorandum Regarding CWA Act Jurisdiction Following Rapanos.

	ovide acreage estimates for non-jurisdictional waters in the review area, where the sole potential basis of jurisdiction is the MBR tors (i.e., presence of migratory birds, presence of endangered species, use of water for irrigated agriculture), using best professional gment (check all that apply): Non-wetland waters (i.e., rivers, streams): linear feet width (ft) Lakes/ponds: acres Other non-wetland waters: acres. List type of aquatic resource: Wetlands: 2.2 acres
	ovide acreage estimates for non-jurisdictional waters in the review area that do not meet the "Significant Nexus" standard, where such inding is required for jurisdiction (check all that apply): Non-wetland waters (i.e., rivers, streams): linear feet, width (ft) Lakes/ponds: acres Other non-wetland waters: acres. List type of aquatic resource: Wetlands: acres
SEC	ON IV – DATA SOURCES:
A. ;	PORTING DATA: Data reviewed for JD (check all that apply - checked items shall be included in case file and, where checked and uested, appropriately reference sources below): Maps, plans, plots or plat submitted by or on behalf of the applicant/consultant: Data sheets prepared/submitted by or on behalf of the applicant/consultant. Office concurs with data sheets/delineation report. Office does not concur with data sheets/delineation report. Data sheets prepared by the Corps: Corps navigable waters' study: U.S. Geological Survey Hydrologic Atlas: USGS NHD data USGS 8 and 12 digit HUC maps U.S. Geological Survey map USDA Natural Resources Conservation Service Soil Survey National wetlands inventory map State/Local wetland inventory map(s): FEMA/FIRM maps: 100-year Floodplain Elevation Photographs: Aerial (Name & Date): GoogleEarth®; Microsoft Bing® or Other (Name & Date): Previous determination: previous permit action at site, which identifies the area as an upland (the existing wetland is a remnant of a ent silvicuture harvest) Applicable/supporting case law: Applicable/supporting scientific literature: Other information (please specify):

B. ADDITIONAL COMMENTS TO SUPPORT JD:

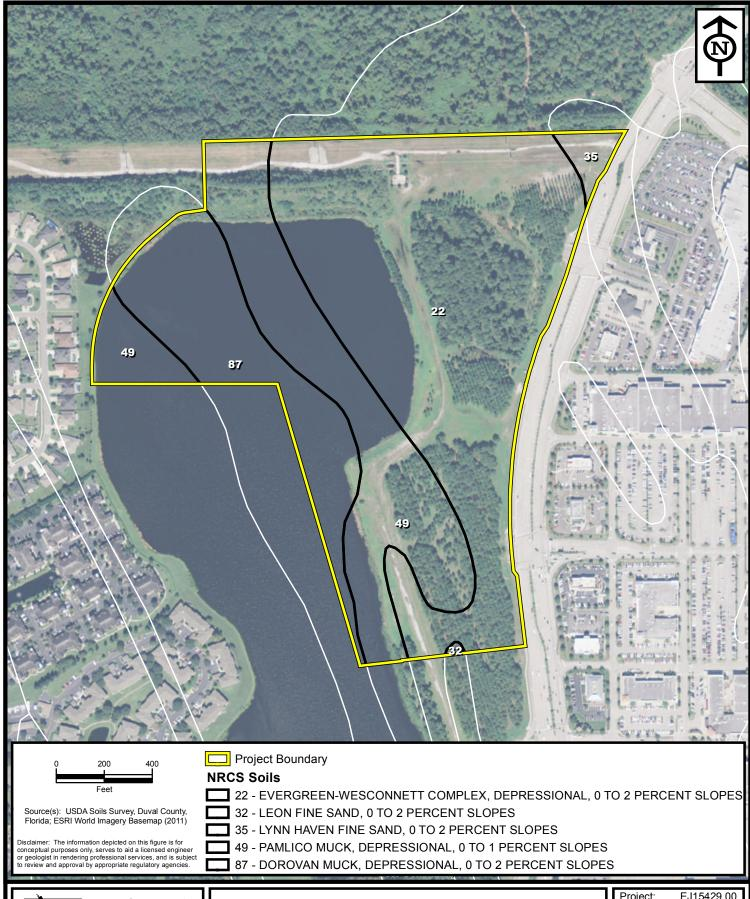




Project Location

Core Property Capital TC-1

Project:	EJ15429.00
Date:	Oct. 2015
Drawn By:	AVL
Checked By:	JRN
Approved By	: TAH
Figure:	1

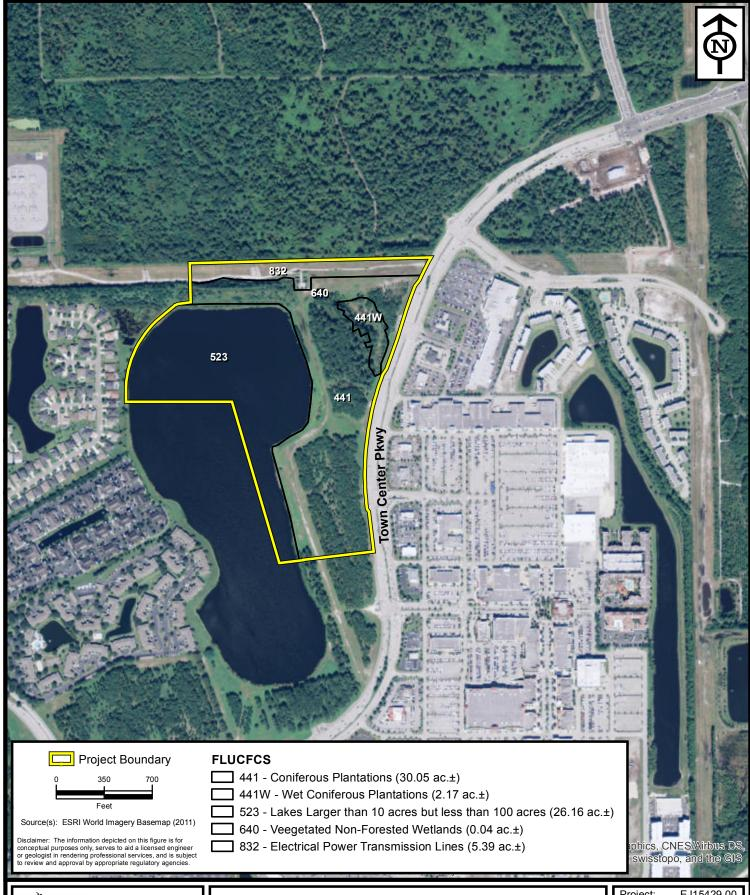




NRCS Soils

Core Property Capital TC-1

Figure:	2
Approved By	/: TAH
Checked By	: JRN
Drawn By:	AVL
Date:	Oct. 2015
Project:	EJ15429.00

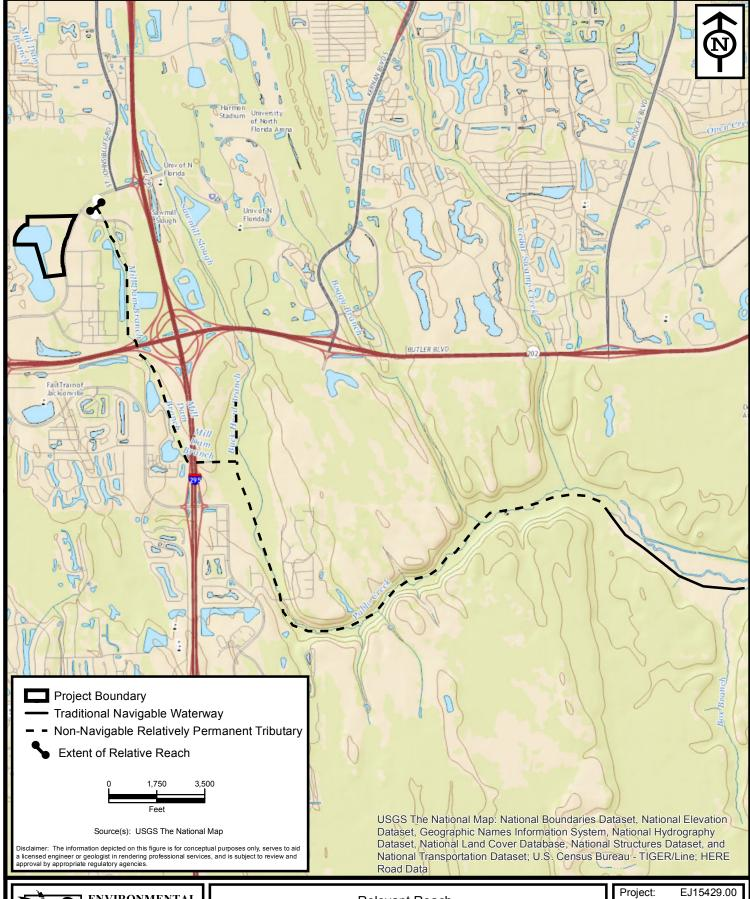




Existing Site Conditions

Town Center Promenade

Project:	EJ15429.00
Date:	Dec. 2015
Drawn By:	NEE
Checked By:	JRN
Approved By	r: LK
Figure:	3





Relevant Reach

Town Center Promenade

Figure:	4
Approved By	r: TAH
Checked By	: JRN
Drawn By:	NEE
Date:	Dec. 2015
Project:	EJ15429.00