# WESTERN EVERGLADES RESTORATION PROJECT

PROJECT DELIVERY TEAM (PDT)
MEETING

November 21, 2016









US Army Corps of Engineers BUILDING STRONG.





**BUILDING STRONG** 

# Schedule & Budget Status



# Schedule & Budget Status



**BUILDING STRONG** 

Study Initiation	August 2016
Alternatives Milestone	16 November 2016
Tentatively Selected Plan Milestone	13 April 2018
Agency Decision Milestone	11 December 2018
Civil Works Review Board Milestone	29 August 2019
Chief's Report	17 December 2019





**BUILDING STRONG** 

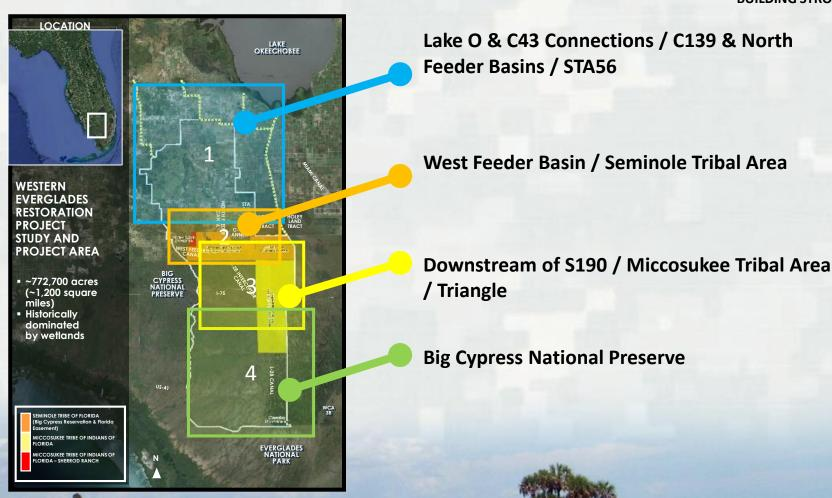
# WERP Alternative Consolidation



# Reference Regions Used in Alternative Development



**BUILDING STRONG** 





# WERP Alternative Consolidation Strategy



**BUILDING STRONG** 

- The goal of consolidating was to reduce the number of alternatives from seven (7) to a more manageable number based on input from the 10/18/16 PDT meeting and subteams.
- Three (3) alternatives were developed that recombined the major features of the seven (7) alternatives presented to the PDT on October 18.
- The set of alternatives encompasses management measures that were not screened out, in some form or at different scales. These measures were suggested during the charrette, Task-Force hosted workshop, PDT meetings, and by the subteams.
- Selected management measures within each region (1 through 4) work synergistically, and should not pose a major constraint on another management measure from an upstream or downstream region.
- The 3 alternatives provide flexibility during modeling, i.e., we are able to scale the management measures up or down to explore improving performance.
- The alternatives are not mutually exclusive, i.e., some management measures can appear in more than one alternative.
- The alternatives are not final at this time. Suggestions for adjustments should be provided before modeling.
- We anticipate that the TSP will be a hybrid of the best aspects of the alternatives, which we will identify during modeling.



# **Alternative Consolidation**



**BUILDING STRONG** 

C

#### 7 CONCEPTUAL ALTERNATIVES, PLUS NO ACTION ALTERNATIVE

#1. SEND LAKE
O REGULATORY
RELEASES
SOUTH FOR
RESTORATION
(INSTEAD OF TO

#2. FULL CANAL
BACKFILLING/
LEVEE
DEGRADES
WITHOUT LAKE
CONNECTION

#3. FULL CANAL
BACKFILLING/
LEVEE
DEGRADES <u>WITH</u>
LAKE
CONNECTION

#4. ACTIVE MANAGEMENT #5. PASSIVE MANAGEMENT #6. TAKE
MINIMAL
ACTIONS
(INCLUDE
FEWEST AND
LEAST
CHALLENGING

#7. MORE GRAVITY-DRIVEN FLOWS

NO ACTION

CONSOLIDATED THE FEATURES IN THE 7 PRELIMINARY ALTERNATIVES TO FOCUSED ARRAY OF 3 ALTERNATIVES

ALTERNATIVE 1
COMBINES FEATURES
FROM 2, 5, 6
NAME: "RESTORE
RAIN-DRIVEN
SYSTEM WITH EXISTING
WATER" (i.e. No lake
connection)

ALTERNATIVE 2
COMBINES FEATURES
FROM 3, 4, 7

NAME: "ACTIVE MANAGEMENT"

ALTERNATIVE 3
COMBINES FEATURES
FROM 1, VARIATIONS
ON OTHERS

NAME: "LARGER RESTORATION FOOTPRINT"

NO ACTION ALTERNATIVE

THE MMs IN THE FOCUSED ARRAY ARE SCALABLE. MMs MAY BE ADDED OR SUBTRACTED IF NEEDED (AS VERIFIED BY MODELING).
THE ALTERNATIVES ARE NOT MUTUALLY EXCLUSIVE, i.e., MMs CAN APPEAR IN MORE THAN ONE ALTERNATIVE.

#### **WERP FOCUSED ALT 1: RESTORE ALT 3: LARGER** S77 \$77 **ALT 2: ACTIVE RAIN-DRIVEN SYSTEM RESTORATION ARRAY** MANAGEMEN WITH EXISTING WATER **FOOTPRINT OF ALTERNATIVES NOT TO SCALE REGION 1 PROBLEMS:** TOO DRY OR TOO WET. **NUTRIENT CONVEYANCE** Deer Fence Canal **REGION 2 PROBLEMS:** ALTERED FLOWS, TOO DRY. **NUTRIENT CONVEYANCE** S-190 Pump Emergency Flows **REGION 3** I-75 Canal I-75 Canal I-75 Canal **PROBLEMS: ALTERED FLOWS** BIG CYPRESS BIG NUTRIENT CONVEYANCE. CYPRESS CYPRESS NATIONAL NATIONAL L28i L28i Ext. NATIONAL WCA-3 TOO DRY OR TOO WET WCA-3 **PRESERVE PRESERVE** PRESERVE WCA-3 **REGION 4** BIG CYPRESS CYPRESS CYPRESS & WCA-3 WCA-3 WCA-3 **PROBLEMS:** NATIONAL NATIONAL @ NATIONAL 0 \$344 PRESERVE **ALTERED FLOWS,** PRESERVE E TOO DRY OR TOO WET 1285 S343A&B **LEGEND OPERABLE CONTROL BACKFILL**/ WETLAND RESTORATION **SPREADER** OPERATIONS **CULVERT** wg **PUMP** PLUGS TREATMENT DEGRADE CONNECTIO **STRUCTURE** (includes **GATED RESTORE** GRAVITY FLOW ADDITIONAL OR ADDITIONAL FLOW CANAL WEIR variations) **♦** DEGRADE ★ BACKFILL/PARTIAL DEGRADE LEVEE ASR

STRUCTURE

**NATIVE VEGETATION** 



# WERP PLANNING ALTERNATIVE 1 CONCEPT



**BUILDING STRONG** 

# "Restore Existing Rain-Driven System With Existing Water"

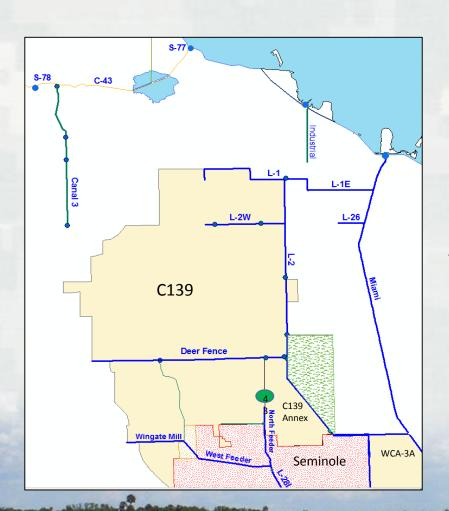
## Overarching Theme:

 Restore the ecological function of the Western Everglades sub-watersheds without reliance on upstream water, promoting a more connected and hydrated ecosystem without significant water management operable control.





**BUILDING STRONG** 



## **Region 1 Highlights:**

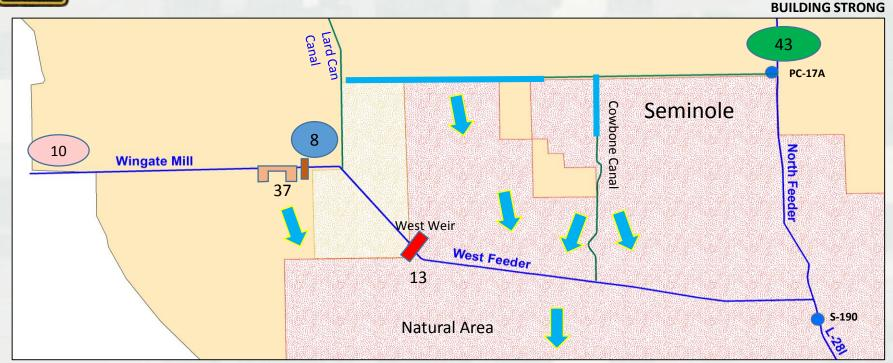
- No new water from Lake Okeechobee.
- 43 North Feeder WQ Treatment

### **Additional considerations:**

 Assumes restoration in the western basins can be accomplished without the added costs of bringing in water from Lake Okeechobee







### Water quality features:

- 10 Inflow water treatment
- 8 West Feeder treatment
- 43 North Feeder treatment

### Water quantity features:

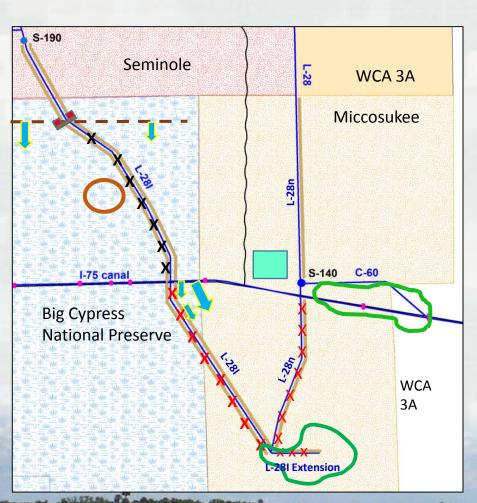
- Wingate Mill Canal Cypress Strand lateral weir
- 13 West Weir spillway
- Passive inline weir east of #37
- Additional canals

Anticipated gravity flows





BUILDING STRONG



### **Restore hydrology:**

- Modify S-140 operations
- X X Fill in L-28n and L-28I canals & remove levees south of I-75; keep a portion of L28I Extension for a Check Station
- X X Backfill L-28I canal north of I-75 with partial levee degrade
- Spreader canal with levee breaks and weir
- Anticipated gravity flows from I-75 canal into NW Triangle

#### **Restore wetlands:**

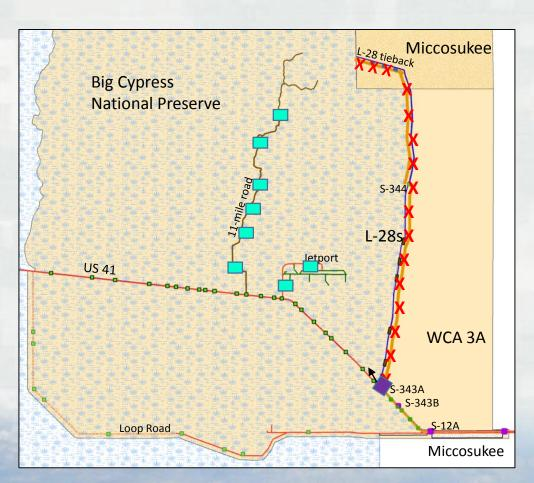
Enhanced wetland restoration
Restore native wetland vegetation

#### **Maintain Access:**

O Big Cypress Sanctuary community



BUILDING STRONG



### **Restore hydrology:**

- X X Degrade levee/backfill L-28s & L-28 tieback canals
- Add conveyance
- Improve/add to existing culverts
- S-343A used as Divide Structure if needed for CSSS-A.

# Other important considerations:

Cape Sable Seaside Sparrow subpopulation A is south of the S-343A&B and S-12A structures.



# WERP PLANNING ALTERNATIVE 2 CONCEPT



**BUILDING STRONG** 

# "Active Management"

## Overarching Theme:

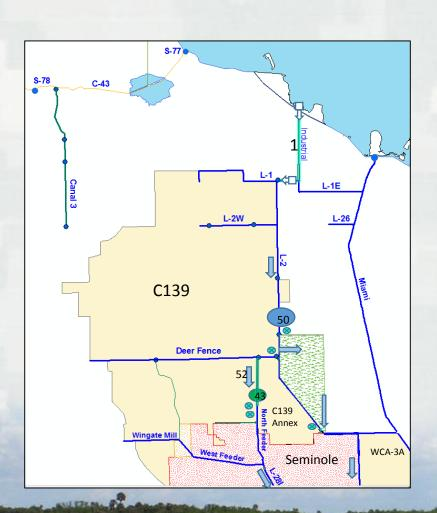
 Provide a series of operable features and lower cost levee/canal improvements along with a connection to Lake Okeechobee to actively operate the system to provide ecological restoration for the Western Everglades area.



## WERP PLANNING ALTERNATIVE 2 CONCEPT: "Active Management"



**BUILDING STRONG** 



#### **Potential Lake Okeechobee Connection**

- Industrial canal
- 52 North Feeder Extension

### **Lake Okeechobee Water Treatment options**

- 50 STA 5/6 extended capacity
- 43 North Feeder

### Storage and more routing options

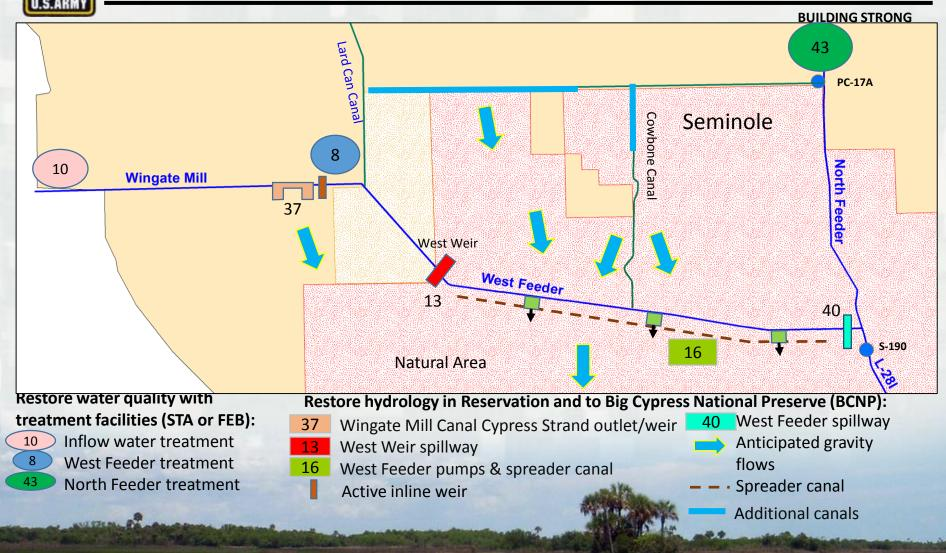
- ASR

  - Deer Fence
  - L2
  - L3



# WERP PLANNING ALTERNATIVE 2 CONCEPT: "Active Management"



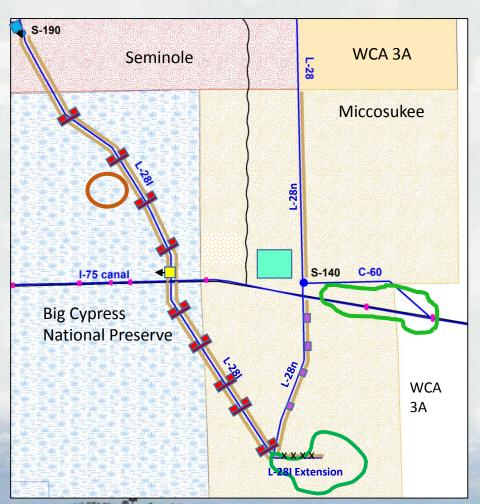




# WERP PLANNING ALTERNATIVE 2 CONCEPT: "Active Management"



**BUILDING STRONG** 



### **Restore hydrology**

- Modify S-140 operations
- L-28n levee breaks south of I-75
- ← S-190 pump & operations
- Levee breaks and step down weirs
  - X Remove L-28I extension (except for check station)
- ◆ Pump water into I-75 canal

### **Restore water quality:**

Enhanced wetland restoration

#### **Reset habitat:**

- Restore native wetland vegetation
- Clear vegetation from conveyance under I-75

### Other important considerations:


Big Cypress Sanctuary community, uses L-28I for access. 26°13'39"N 80°55'40"W



# WERP PLANNING ALTERNATIVE 2 CONCEPT: "Active Management"



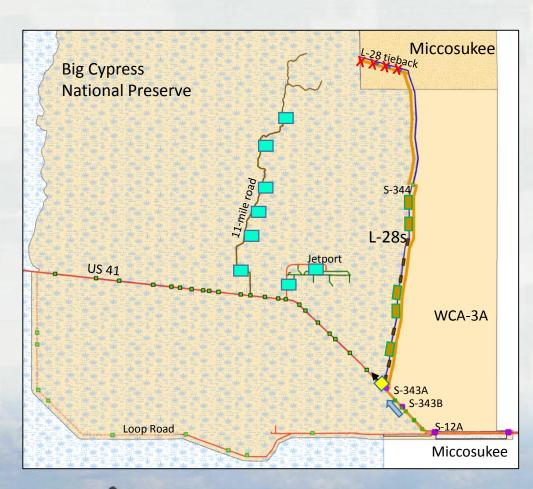
**BUILDING STRONG** 



- X X Degrade levee/backfill L-28 tieback
- Add conveyance culverts
- Improve/add to existing culverts
- Pump to send water NW along US-41, away from CSSS-A
  - of S-344, divert flow into dwarf cypress
  - 57 Modify S-343A&B, S-12A schedules move water northwest

### Other important considerations:

Cape Sable Seaside Sparrow subpopulation A is south of the S-343 and S-12 structures.





# WERP PLANNING ALTERNATIVE CONCEPT 3



**BUILDING STRONG** 

# "Larger Restoration Footprint"

## Overarching Theme:

 Seek to restore Big Cypress National Preserve and also the upstream watersheds by providing multiple Lake Okeechobee connections and recommendations from the Seminole and Miccosukee Tribes. Manage potential differences in water levels between WCA3A and BCNP with operable structures.





**BUILDING STRONG** 



# Potential Lake Okeechobee Connections

- 1 Industrial canal
- 7 C-43 Canal 3
- 52 North Feeder Extension

# Lake Okeechobee Water Treatment options

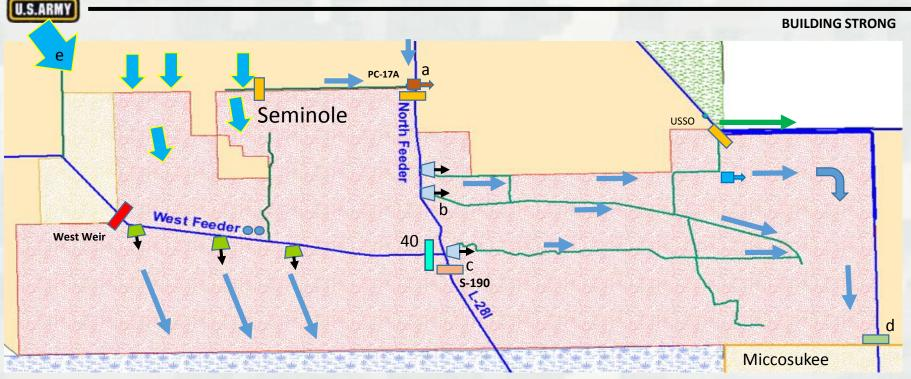
- 50 STA 5/6 extended capacity
- 43 North Feeder

### Storage and more routing options

- ASR
  - Deer Fence
  - L2
  - L3







#### **Restore hydrology in Reservation:**

- PC-17A pump & emergency weir 40
- b East canals hydration
- c Cease S-190 discharge
- USSO to L-3
- d L28 adjustable weir

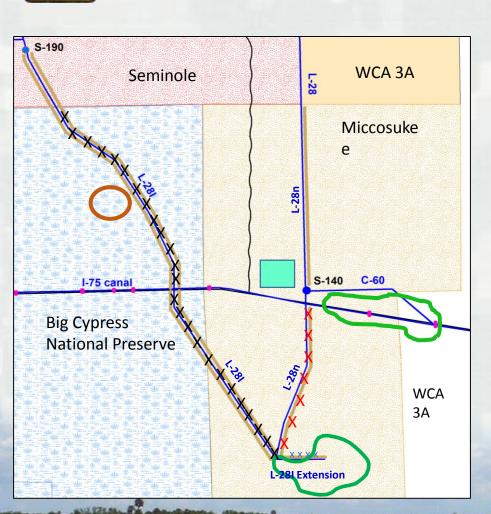
- 40 West Feeder spillway
- West Feeder adjustable weirs
- 13 West Weir modification or removal
- New water supply/gravity flows
- Adjust siphons

- Canal block/divide structure
- East marsh hydration pump
- East marsh rehydration





**BUILDING STRONG** 



### **Restore hydrology:**

- Modify S-140 operations
- X X Fill in L-28n canal & remove levee, south of I-75
- X X Fill in L-28I & remove levee except to retain access
- x x Remove L-28I extension (except for check station)
- S-190 emergency flows only

#### **Restore wetlands:**

- Enhanced wetland restoration
- Restore native wetland vegetation

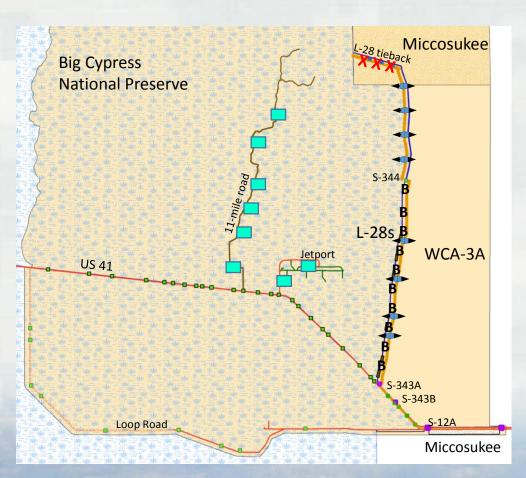
### Other important considerations:

Big Cypress Sanctuary community, uses L-28I for access. 26°13'39"N 80°55'40"W





**BUILDING STRONG** 



### **Restore hydrology:**

- X X Degrade levee/backfill L-28 tieback.
- **B B** Only backfill canal south of S-344.
- Operable control structures through levee
- Add conveyance
- Improve/add to existing culverts

### Other important considerations:

Cape Sable Seaside Sparrow subpopulation A is south of the S-343 and S-12 structures.





**BUILDING STRONG** 

# Alternatives Milestone Meeting Highlights

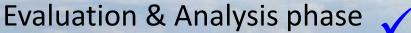


# Alternatives Milestone Meeting (AMM)



**BUILDING STRONG** 

- This meeting does not finalize our alternatives\*
- Held on November 16, 2016 (46 working days from kickoff meeting)
- USACE Vertical Team members from Headquarters (DC), Atlanta, Jacksonville
- Agenda covered:
  - WERP background historic and current conditions
  - POOC
  - Work the team has done Meetings, management measure screening and alternative formulation & consolidation
  - Schedule & budget
- Vertical Team gave approval to move forward into Alternative





# **AMM - What We Heard**



**BUILDING STRONG** 

- Team is doing a great job with a tough project! Keep going!
- Questions about objectives
  - Fire Risk
  - Resilience
- Questions about evaluation of benefits
  - Benefits to estuaries
  - Connectivity
- Connection to Lake Okeechobee as part of this plan
  - Not originally part of the Yellow Book projects
  - Make sure we're telling the right story





**BUILDING STRONG** 

# Water Quality Subteam





**BUILDING STRONG** 

# **Engineering Subteam**



# **Engineering Subteam**



**BUILDING STRONG** 

## **Progress:**

- Collaborated with other sub-teams to develop alternatives and alternatives maps
- Developed draft Existing Conditions Baseline (ECB) and Future Without (FWO) condition assumptions
- Inventoried existing model platforms and available data; developed modeling needs
- Conceptualized modeling strategy

## What's next?

- Next subteam meeting is Monday, Nov. 28 at 1:30pm
  - AMM recap potential discussion on Regions 1 and 4
  - Finalize FWO/ECB assumptions table
  - Further discuss upcoming modeling needs (Tamiami Trail culverts, Loop Rd.)





**BUILDING STRONG** 

# **Eco Subteam**

## ECO SUB TEAM TASKS

- Support plan formulation efforts in development of management measures and alternatives
  - Identify environmental screening criteria
- Identify performance measures (PMs) to be used in WERP plan formulation efforts
  - Support selection of the Recommend Plan with development of a planning model
- Support the evaluation of environmental effects (NEPA)
- Develop monitoring and adaptive management plan
- Coordinate environmental concerns

# PERFORMANCE MEASURE OVERVIEW

### **DEFINITIONS**

- PMs are indicators of conditions in the natural system that have been determined to be characteristic of a healthy, restored ecosystem.
  - Role of Conceptual Ecological Models (CEMS) in CERP
- Each PM should address at least one or more of the project objectives within the period of analysis.
- PMs are used to predict performance of alternative plans.
  - Metric
  - Target
  - Spatial Extent (Location)

## PERFORMANCE MEASURES

### PLANNING - BIG PICTURE (WHAT'S TO COME!)

- Habitat Unit (HU): USACE metric used for environmental benefits
  - Habitat Quality Index (HSI): Measured over a geographic area; scores assigned: 0 = worst, 1 = best
  - Quantity = Acres
  - Quantity X Quality = HU
- Methodology used to calculate HUs (i.e. Planning Model) requires review by the National Ecosystem Restoration Planning Center of Expertise and subsequent approval by USACE Headquarters Model Certification Panel



## **EVALUATION OF ALTERNATIVES**


Develop/refine predictive performance measures & targets to evaluate and compare a alternatives to help choose Tentatively Selected Plan.

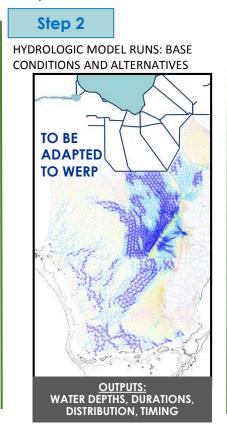
#### Step 1

FINISH DEVELOPING H&H MODEL,

FINISH
DEVELOPING
PREDICTIVE
PERFORMANCE
MEASURES (PMs)
AND TARGETS,

ECO-PCX COORDINATION AND APPROVAL





#### Step 3

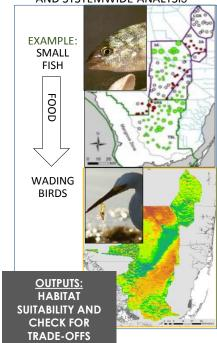
CALCULATE % OF TARGETS ACHIEVED (PERFORMANCE MEASURES) PER ZONE

Use Approach Similar to Prior Studies: PMs apply to zones to calculate habitat quality changes per area.



#### Step 4

ASSESS ADDITIONAL ECOLOGICAL EFFECTS AND SYSTEMWIDE ANALYSIS







**BUILDING STRONG** 

# Next Steps, Action Items & Wrap Up



# PDT Action Items and Wrap Up



**BUILDING STRONG** 

## PDT Meetings:

- December 19<sup>th</sup> or 20<sup>th</sup>: 1 5:00PM
- January 24<sup>th</sup>: 1 5:00PM

## Identify WQ needs per habitat

- Send any data you might have that identifies water quality thresholds per habitat in WERP.
   We need your help on this!
   Please send! E.g. do you have results that show how many ppb of P trigger a change in a specific habitat type in the WERP area?
- kelly.j.keefe@usace.army.mil

### **Subteam Meetings:**

Engineering: Mondays, 1 -

2:30PM

Plan Formulation: Tuesdays, 1 -

4:30PM

Water Quality: Thursdays, 10 -

12:00PM

Eco: Thursdays, 1 - 3:00PM



# **Next Steps**



**BUILDING STRONG** 

