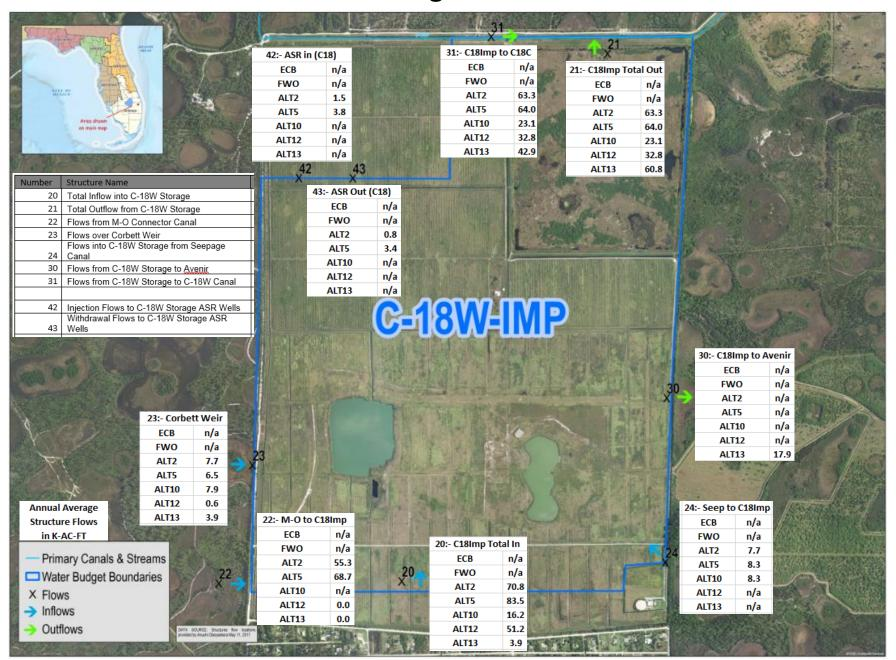
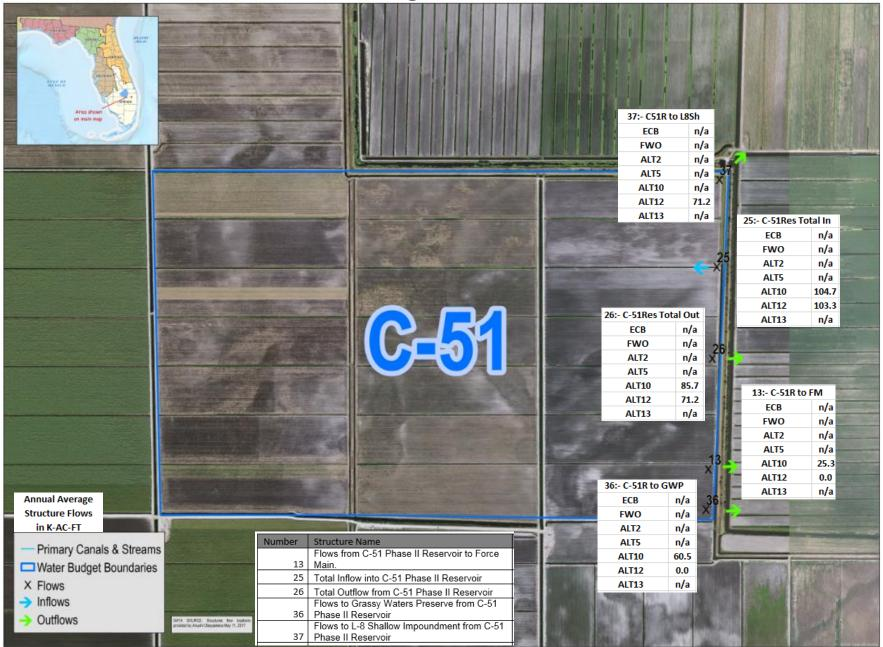
# LRWRP Annual Average Structure Flow Maps

Revised:05/25/2017

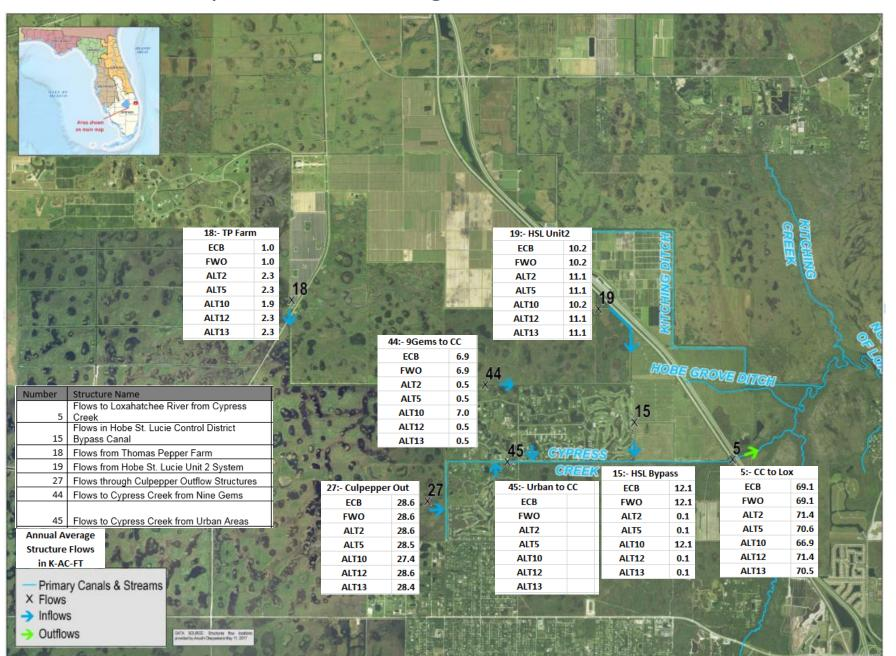
#### C-18W-IMP Annual Average Structure Flows in K-AC-FT



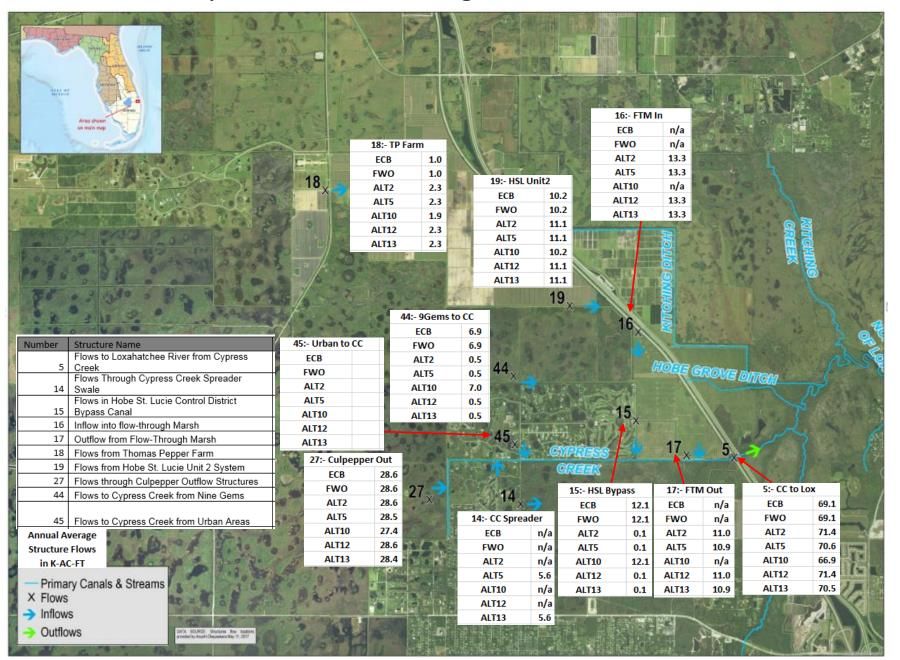
## C-51-IMP Annual Average Structure Flows in K-AC-FT



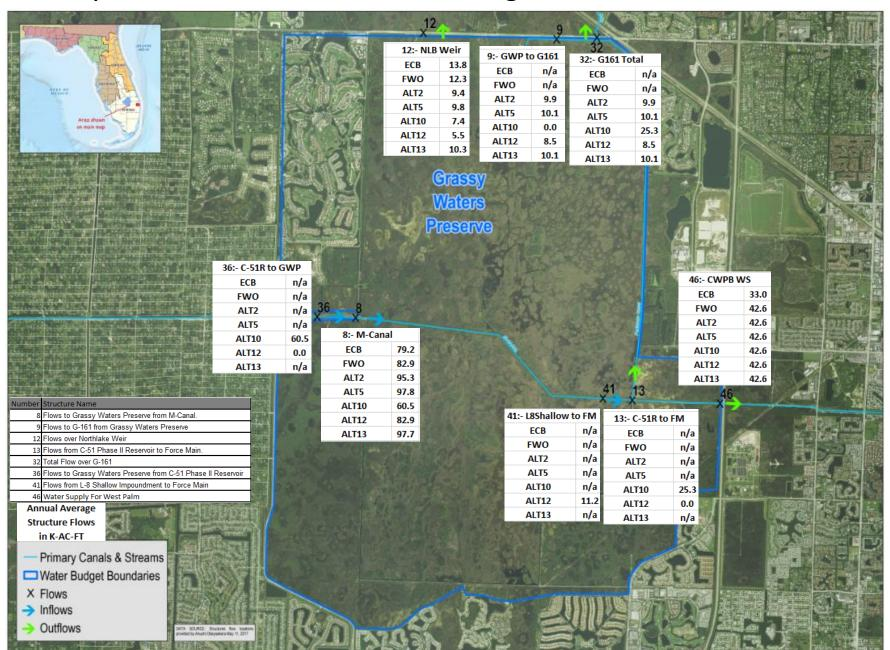
## Flowway-3 Annual Average Structure Flows in K-AC-FT



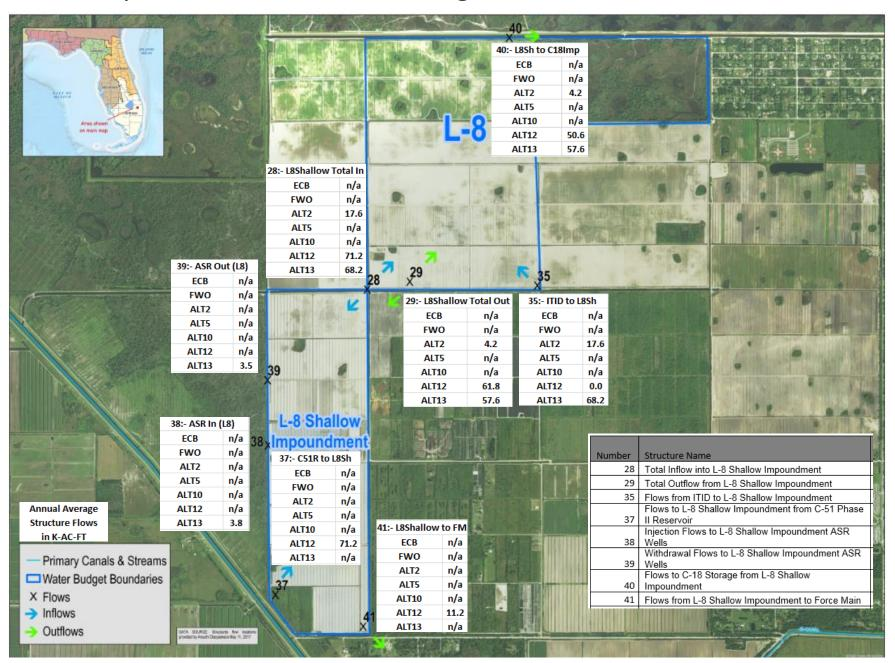
## Flowway-Alts Annual Average Structure Flows in K-AC-FT



# Grassy Waters Preserve Annual Average Structure Flows in K-AC-FT



#### L-8 Impoundment Annual Average Structure Flows in K-AC-FT



### LRWRP Model Domain Annual Average Structure Flows in K-AC-FT

